THEARBORS

DESIGN REVIEW BOARD JANUARY 5, 2023

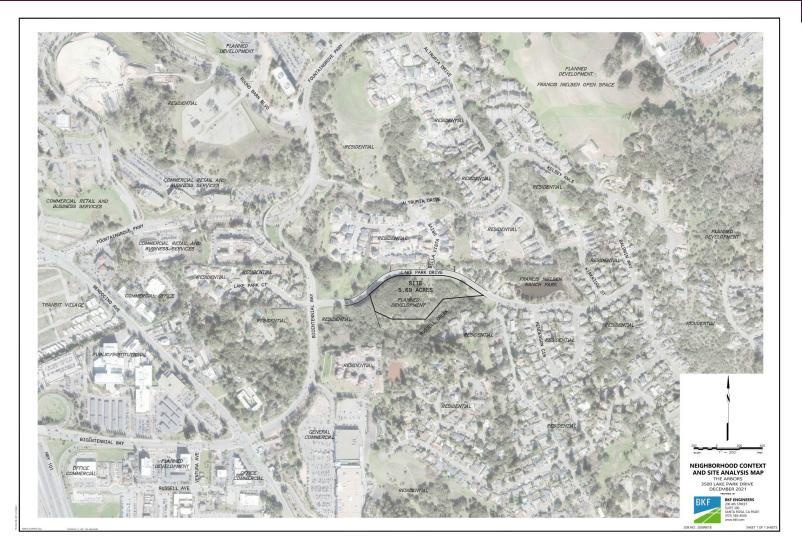
THE ARBORS: BRIEF HISTORY

- The Arbors is part of the Nielsen Ranch Development
- The Overall Site Development Plan was approved by the Planning Commission in 1992
- The Plan consisted of:
 - Approximately 100 detached single-family homes
 - Lake at Nielsen Park
 - 10 acres of Open Space/Park
 - Condominiums/Townhouses

THE ARBORS SUBDIVISION

- The Arbors Subdivision was approved by the Planning Commission on April 8, 2010
- The Approved and Recorded Arbors Subdivision is:
 - A 37-lot single-family attached residential subdivision consisting of:
 - 14 duets (28 lots) and
 - 3 lots of three attached homes (9 lots)
 - Five Building Types and a total of 8 floor plans
 - Building sizes range from 2,546 sq. ft. to 1,851 sq. ft.
 - All units are two-story with attached garages

NEIGHBORHOOD CONTEXT



SURROUNDING NEIGHBORHOOD: BELLAVISTA DRIVE





SURROUNDING NEIGHBORHOOD: LAKE PARK DRIVE





SURROUNDING NEIGHBORHOOD: HOMES ACROSS FROM THE PROJECT



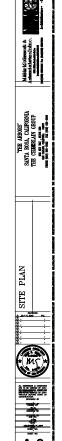


SITE MAP



SITE PLAN FOR THE ARBORS





UNIT DISTRIBUTION

II G 2518 2, 4 H 2546 1, 3 II F 2461 5, 6, 18, 19, 20, 21, 36, 37 III A 1851 25, 27, 29, 8, 9, 15, 17 B 1970 24, 26, 28, 7, 10, 14, 16 IV A 1851 35, 32, 13 B 1970 33, 30, 11 C 2019 34, 31, 12 V D 2098 23 E 2005 22	Building Type	Plan	Square Footage	Lot Number
III F 2461 5, 6, 18, 19, 20, 21, 36, 37 IIII A 1851 25, 27, 29, 8, 9, 15, 17 B 1970 24, 26, 28, 7, 10, 14, 16 IV A 1851 35, 32, 13 B 1970 33, 30, 11 C 2019 34, 31, 12 V D 2098 23	l			
III		Н	2546	1, 3
III				
B 1970 24, 26, 28, 7, 10, 14, 16 IV A 1851 35, 32, 13 B 1970 33, 30, 11 C 2019 34, 31, 12 V D 2098 23	II	F	2461	
B 1970 24, 26, 28, 7, 10, 14, 16 IV A 1851 35, 32, 13 B 1970 33, 30, 11 C 2019 34, 31, 12 V D 2098 23				
IV A 1851 35, 32, 13 B 1970 33, 30, 11 C 2019 34, 31, 12 V D 2098 23	=	Α	1851	
B 1970 33, 30, 11 C 2019 34, 31, 12 V D 2098 23		В	1970	
B 1970 33, 30, 11 C 2019 34, 31, 12 V D 2098 23				
C 2019 34, 31, 12 V D 2098 23	IV	Α	1851	35, 32, 13
V D 2098 23		В	1970	33, 30, 11
		С	2019	34, 31, 12
E 2005 22	V	D	2098	23
		Е	2005	22

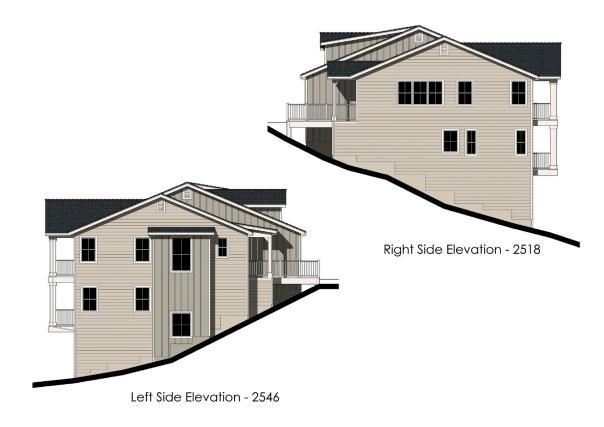
ARCHITECTURE: BUILDING TYPE I



Front Elevation



Rear Elevation



ARCHITECTURE: BUILDING TYPE II







ARCHITECTURE: BUILDING TYPE III



Rear Elevation





Right Side Elevation-1851



Front Elevation

ARCHITECTURE: BUILDING TYPE IV



Front Elevation



Left Side Elevation - 1970





Right Side Elevation - 1851

ARCHITECTURE: BUILDING TYPEV



