

400 Gate Way – PRJ19-023 (CUP19-048 & ZV19-002)

Woodgate Glen PUD Security Fence

Planning Commission Meeting of July 9, 2020 Michael Wixon Contract Planner Planning and Economic Development



Request for:

- ➤ An 8-ft high decorative wrought iron security fence that encroaches into the minimum 30-ft setback from bank of creek.
- Conditional Use Permit and Zone Variance Applications



Project History

- Feb 14, 1978 City Council Approves Rezone and Preliminary Development Plan and Policy Statement
- May 22, 1980 City Council Approves New Rezone, Development Plan and Policy Statement for 224 Unit MFR Complex (Ord. 2105)
- March 26, 1981 -- PC approves CUP for MFR Complex (Reso. 5047)
- July 7, 1983 DRB Approves Final Design Review MFR Complex







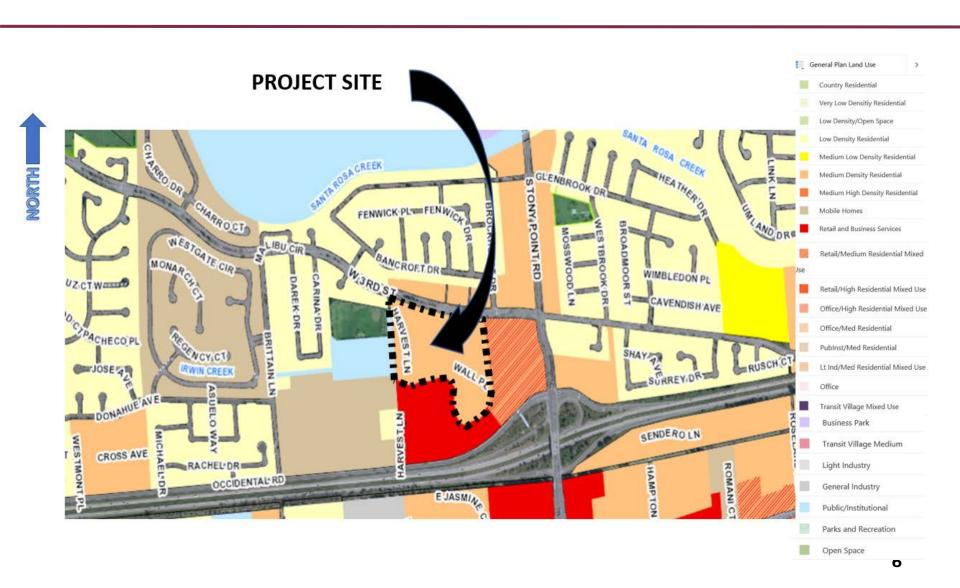


Project Location & Zoning Classification





General Plan Land Use



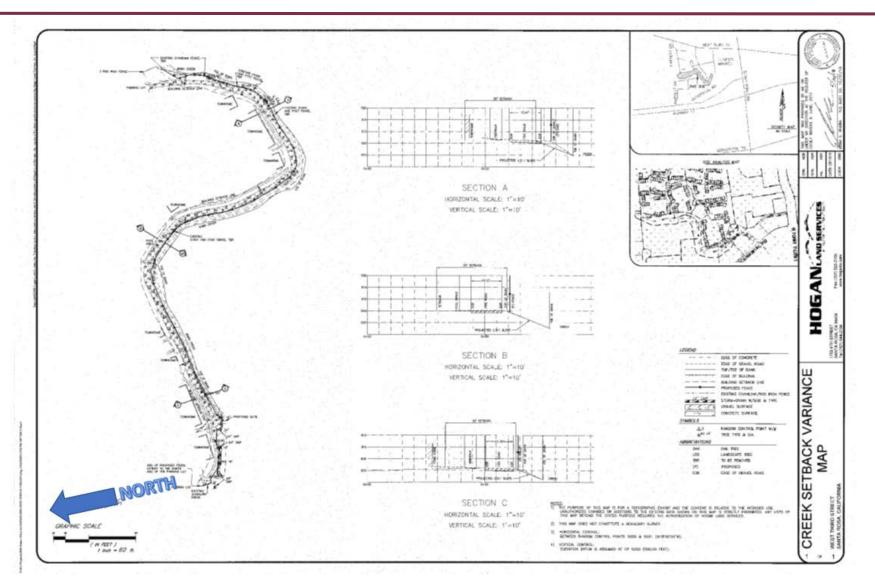






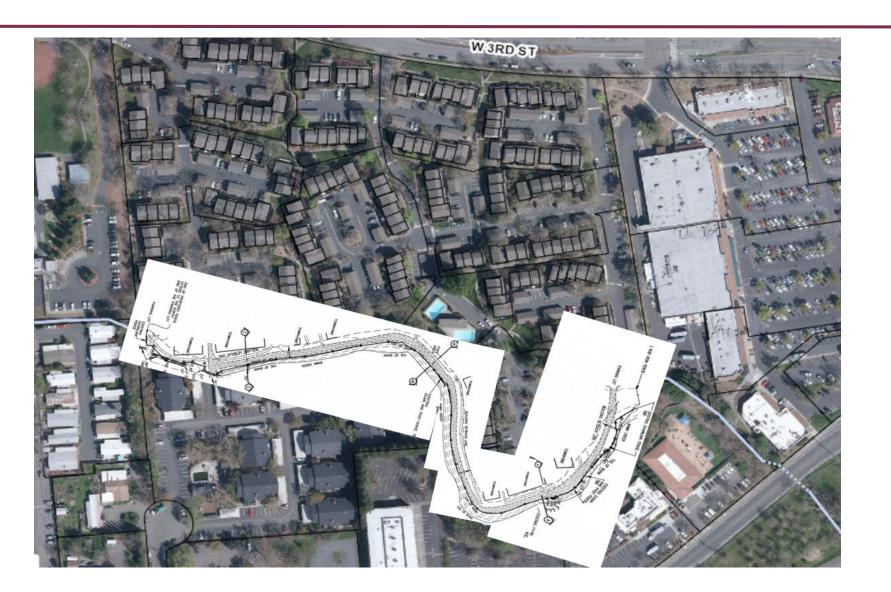


Creek Setback Variance Map





Approx. Fence Location Superimposed







Approximate Fence Location Map

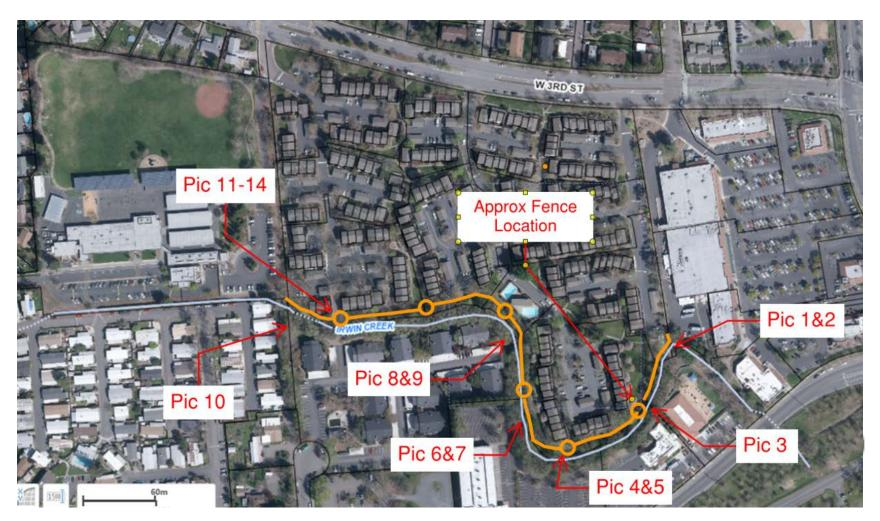




Video Overview



Picture Reference Map















































Proposed Fence Images (Pics 11 & 12)





Proposed Fence Images (Pics 13 & 14)





Questions and Discussion

Mike Wixon
Contract Planner
Planning and Economic Development
MWixon@srcity.org
(707) 543-4659