

## **Roseland Area Projects:**

# Roseland Area/Sebastopol Road Specific Plan and preliminary work toward future Roseland Area Annexation

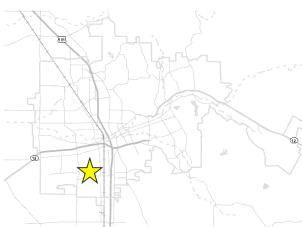
City Council Meeting October 18, 2016 Jessica Jones Senior Planner Planning and Economic Development



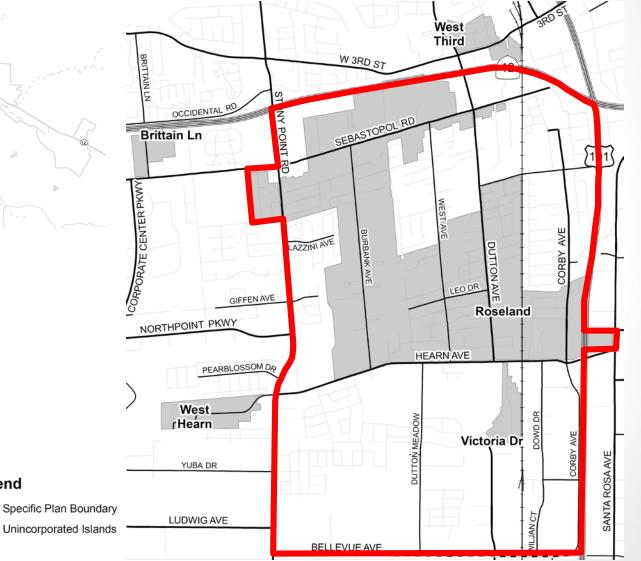
## **Project Description**

- Roseland Area/Sebastopol Road Specific Plan
- Amendments to General Plan, Downtown Station Area Specific Plan, Zoning Code and Bicycle and Pedestrian Master Plan
- Rezoning and Prezoning
- Environmental Impact Report (EIR)

## **Project Location**



Legend



3

## **Project Location - Aerial**



4

## **Project History**

- January 2014: City received a grant to develop the Roseland Area/Sebastopol Road Specific Plan
- June 9, 2016: Commission Public Hearing
- June 23, 2016: Commission meeting response to comments on Draft Specific Plan
- September 8, 2016: Commission unanimously recommended approval to Council

## **Community Engagement**

Community Engagement was a major component

• Outreach methods included:

✓Local events

✓ Stakeholder meetings

✓ Steering Committee

Community workshops

Technical Advisory

Committee

Project flyers

✓ Media alerts

✓Social media

 Local newspapers and radio stations

- ✓ Project website
- e-mail distribution

## **Community Engagement**

Stakeholder Meetings: Bayer Farm



Community Events: Cinco de Mayo



Community Workshops



## **Project Principles**

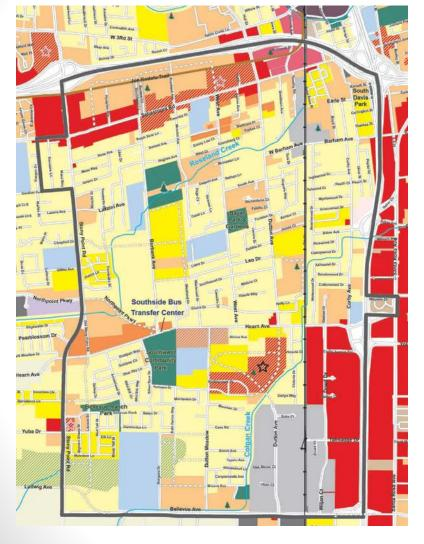
- Engage the community
- Make the physical environment better
- Establish land use and policy to guide development toward transit supportive uses and a healthy community
- Improve connections

Promote community health and equity

## **Components of Specific Plan**

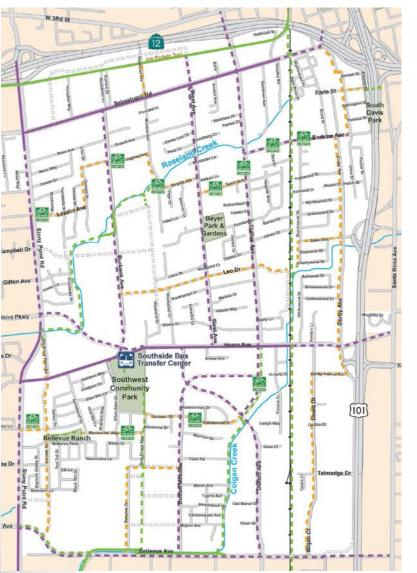
0

- Land Use and Housing
- Circulation
- Public Services
- Implementation and Financing



## Land Use Plan

- At buildout: 119 additional residential units; 20,000 sq ft additional public institutional
- Factors:
  - Community input
  - Existing development
  - Approved/pending development
  - Sebastopol Rd Urban
    Vision Plan



#### Circulation Changes Bicycle and Pedestrian

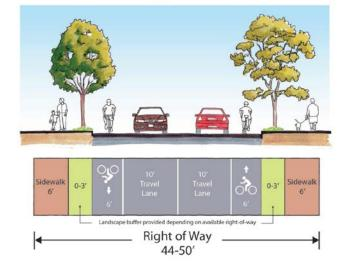
- Filling in gaps in sidewalks
- Improved crossings at intersections
- New pedestrian and
  bicycle routes focused
  on improved east/west
  connections

### Circulation Changes Vehicular



- Improvements:
- New east/west streets
- Hearn Ave
  overcrossing wide
  - overcrossing widening
- New overcrossing at Bellevue Ave
  - Intersection improvements

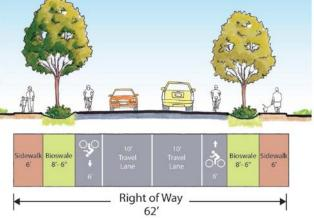
### **Circulation Changes** Vehicular



#### Northern Section Street Design (north of Roseland Creek Elementary

- New street design: Burbank Ave
- General Plan designates Burbank Ave as a scenic road

Southern Section Street Design



 Design provides greater safety for pedestrians and bicyclists while maintaining rural aesthetic

#### Circulation Changes Transit

- CityBus provides a fixed-route service to the plan area
- The recently approved Reimagining CityBus project will result in transit service improvements
- No transit changes are proposed with the Specific Plan



## **Public Facilities**

- Identifies how infrastructure facilities (sewer, water, telecommunications and electricity) will be provided
- Includes projected infrastructure needs
- Details public services (police, fire, schools, and parks and recreation)

## **Implementation and Financing**

- Outlines steps necessary for successful plan implementation
- Identifies regulatory and programmatic steps necessary to implement the plan, and physical improvements needed to support future development
- Identifies likely funding sources and mechanisms to finance identified improvements

## **Recommended Changes to Specific Plan**

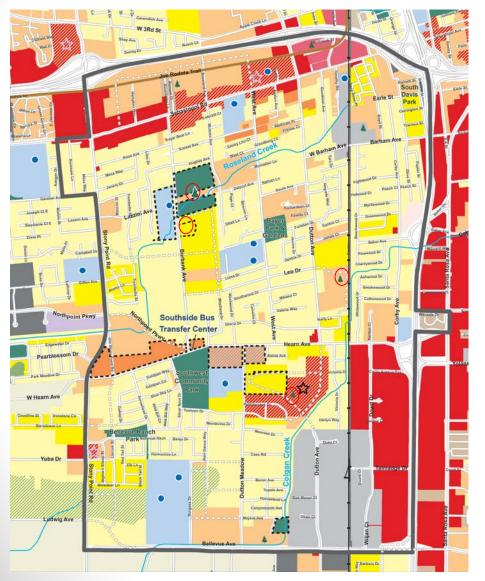
- Changes are recommended to the Specific Plan based on comments provided by the Planning Commission:
  - ✓ Technical corrections✓ Strengthening/addition of several policies
- Included in draft resolution of approval

#### General Plan Text Amendments

- Reference Specific Plan document in Introduction
- Add policies from Specific Plan in Land Use and Livability
- Update the roadway and bicycle corridor maps and references in Transportation



#### General Plan Land Use Diagram Amendments

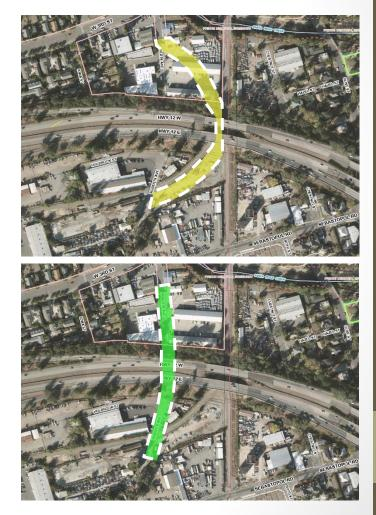


- Change land use designation (83 parcels)
- Add Specific Plan boundary
- Move tree symbols
- Delete neighborhood shopping center star

9

#### Downtown Station Area Specific Plan Amendment

- Northeast corner of plan area overlaps with Downtown Station Area Specific Plan
- Limited space under existing overpass, preference for straight alignment
- Planning Commission recommended realignment



20

#### Zoning Code Text Amendments – Mobile Food Vending

- Allowed on private property only accessory to a main restaurant
- Identified as a key issue to maintaining the unique character of Roseland



 Proposal: Allow on private property along Sebastopol Rd, between Stony Point Rd and Olive St, with a Minor Use Permit

## **Zoning Code**

Text Amendments – Burbank Avenue Scenic Roadway

- General Plan designates Burbank Ave as a scenic road
- Proposal: Add to the roadways listed in the Scenic Road (-SR) Combining District



Includes greater front setbacks to protect scenic resources (20-25 ft depending on building height)

## **Zoning Code**

Text Amendments – Sebastopol Rd Nonconforming

- Concerns regarding legal nonconforming status of industrial businesses north of Sebastopol Rd
- Sebastopol Rd Urban Vision Plan (2007) changed land use to medium density residential/retail



 Proposal: Increase time limit for maintaining legal nonconforming status to 24 months

## **Zoning Code**

Text Amendments – Rural Heritage Combining District

- Concerns regarding loss of unique, rural character if
  W. Hearn Ave is annexed
- Proposal: New Rural Heritage (-RH)
   Combining District to recognize, preserve and enhance the rural character; and



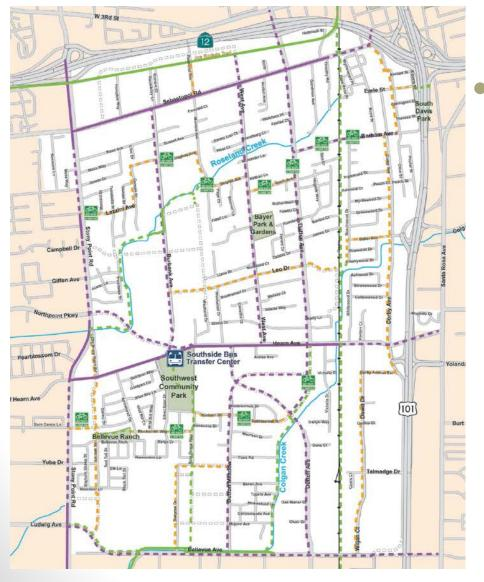
Change land use to Very Low Density Residential

### Zoning Code Parcel Rezonings and Prezonings

- Rezone 190 parcels consistent with General Plan
- Prezone 1,606 parcels consistent with General Plan
- Add –RH to properties along W. Hearn Ave
- Add –SR to properties along Burbank Ave
- Rezone two Planned Development (PD) districts to standard zoning



#### Bicycle and Pedestrian Master Plan Amendment



- Add the following to Master Plan:
  - 1.8 miles of Class I
  - 1.36 miles of Class II
  - 2.95 miles of Class III
    - Possible future
      connection linking
      Roseland to SMART
      multi-use path

26

#### Environmental Impact Report Overview

- EIR prepared to assess potential environmental effects of the Specific Plan, future annexation and associated amendments
- "Program level" document that generally analyzes the broad environmental effects of a project

### Environmental Impact Report Public Scoping Meeting

- Scoping meeting: February 1, 2016
- Opportunity for the public to provide input on the scope and content of the EIR
- Public comment focused primarily on:
  - ✓ Cultural resources
  - Brownfield issues
  - ✓ California Tiger Salamander
  - Creek protection

- ✓ Water supply
- ✓ Air quality
- ✓ Noise
- ✓ Traffic

### Environmental Impact Report Potentially Significant Impacts

- Specific Plan and proposed annexation have potential to generate environmental impacts that could be significant
- Most potential impacts are either less than significant, or can be mitigated
- Four impacts were deemed significant and unavoidable: 1 in Air Quality, and 3 in Traffic and Transportation



### Environmental Impact Report Project Alternatives

 CEQA requires an EIR describe a range of reasonable alternatives that would feasibly attain most of the basic objectives of the project, but would avoid or substantially lessen any of the significant effects

✓ No Project

- Reduced Development Potential
- Reduced Development Alternative does not achieve the project objectives

#### Environmental Impact Report Public Review of Draft EIR

- 45-day public review period: May 20, 2016 July 5, 2016
- 12 letters/e-mails received
- 17 people, including the Commission, provided comments at public hearing

#### Environmental Impact Report Final EIR

- August 18, 2016 Final EIR released
- Includes response to all written and oral comments
- No changes identified in the Final EIR resulted in a need to re-circulate
- Changes to the Specific Plan recommended by the Commission do not require changes to the EIR



## **Statement of Overriding Considerations**

- EIR identifies four significant and unavoidable impacts: 1 in Air Quality and 3 in Traffic and Transportation
- To approve the project despite these impacts, the City must state the reasons for its action in writing and include it in the record of project approval



## Statement of Overriding Considerations Air Quality

- Over the years Santa Rosa has modified its planning policies and land use regulations to increase residential densities near transit facilities
- Such a land use pattern is designed to reduce auto trips and is supportive of a program of greenhouse gas reduction
- The Specific Plan will provide a more efficient settlement pattern compared to the current General Plan for the plan area

#### Statement of Overriding Considerations Traffic and Transportation

- For the City to meet its state-mandated share of regional housing needs, residential development must continue to be allowed, and at higher densities
- Commercial and industrial development are also needed to provide services and jobs
- The Specific Plan provides for development in a manner that supports transit and encourages alternative transportation modes, minimizing traffic impacts to the greatest extent feasible

35

## Review by Other City Boards

 May 19, 2016 – Bicycle and Pedestrian Advisory Board

Asked questions – no comments provided

- June 9, 23 and September 8, 2016 Planning Commission
  - Unanimously moved to recommend approval to Council

## Recommendation

It is recommended by the Planning Commission and the Planning and Economic Development Department that the Council:

- By resolution certify the Final EIR, adopt the Specific Plan (with recommended changes), approve amendments to the General Plan and Bicycle and Pedestrian Master Plan; and
- Introduce three ordinances amending the Zoning Code, and Rezoning and Prezoning parcels consistent with the General Plan and Specific Plan

## Questions

Jessica Jones

Senior Planner

Planning and Economic Development

jjones@srcity.org

(707) 543-3410