

Southeast Greenway Revised Draft EIR

February 14, 2019

Jessica Jones Supervising Planner Planning and Economic Development Terri McCracken PlaceWorks

> Zack Matley W-Trans 1

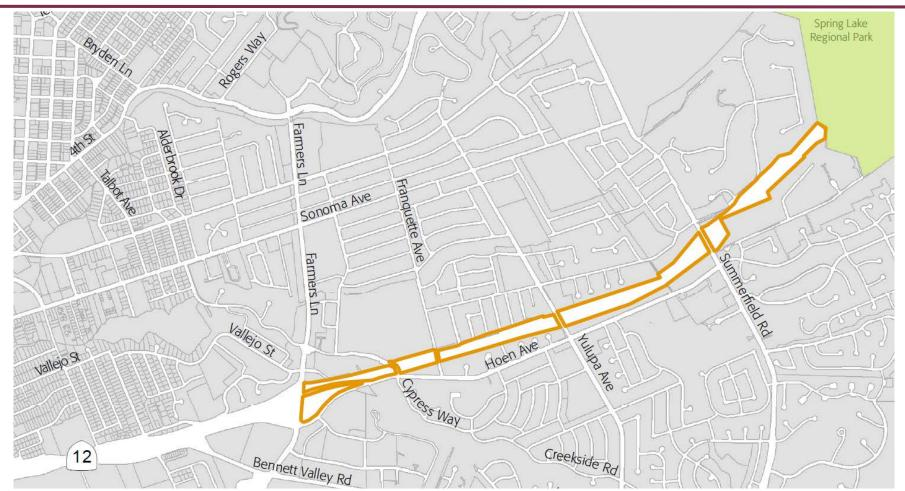


Purpose of Hearing

- Review of the Revised Draft Environmental Impact Report (EIR) for the Southeast Greenway project
- Accept comments on the Revised Draft EIR



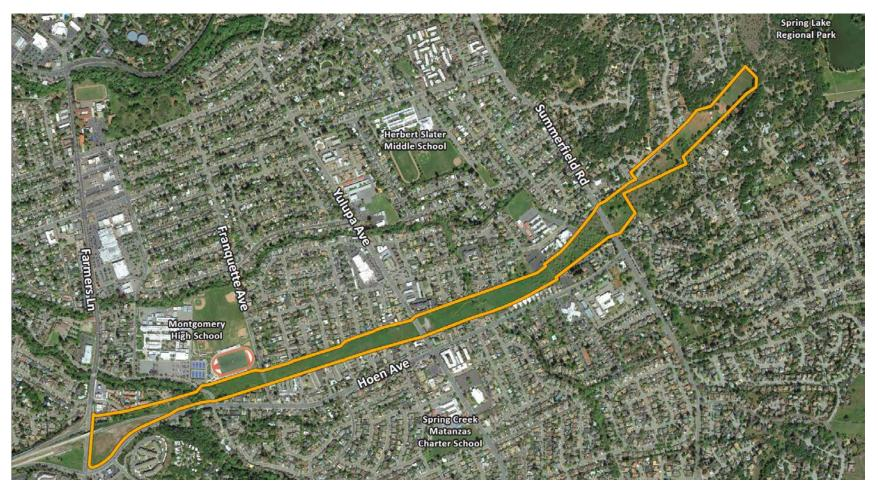
Project Location Street Map



57 acres in southeast Santa Rosa Spans 1.9 linear miles from Farmers Ln/Hwy 12 to Spring Lake Regional Park ³



Project Location Aerial



57 acres in southeast Santa Rosa Spans 1.9 linear miles from Farmers Ln/Hwy 12 to Spring Lake Regional Park

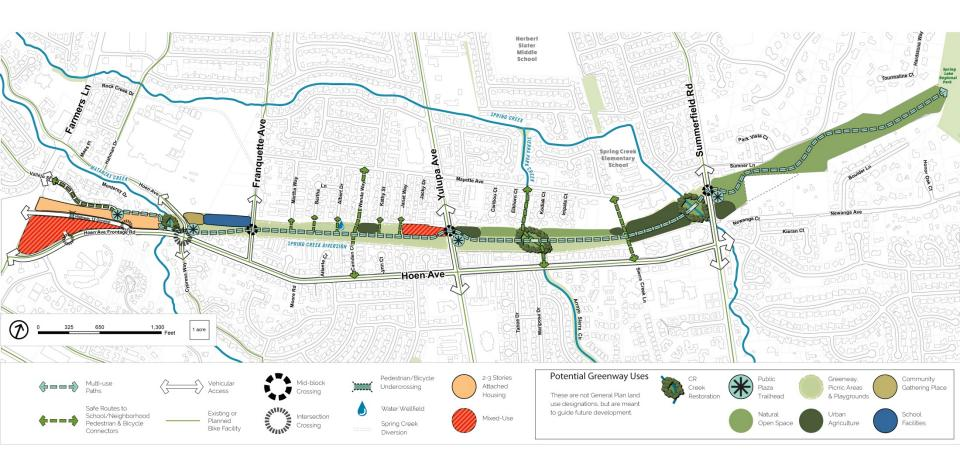


Project Description

- Project: General Plan and Zoning Code Amendments, and Rezoning.
 - ✓ Result in up to 47.2 acres of parks/open space, 244 multi-family units, and 12,000 sq. ft. of commercial
- No physical changes proposed at this time



Land Use and Circulation Concept Illustrative Map





Project History

- October 2011 and April 2013: Council goals
 - "Acknowledge Southeast Greenway community planning projects."
 - "Support Efforts of Southeast Greenway Campaign by Monitoring and Providing Information."
- June 17, 2014: City joined the Southeast Greenway Community Partnership
- August 20, 2014: California Transportation Commission rescinded the freeway adoption



- October 6, 2015: Council initiated a General Plan Amendment, Rezoning, and EIR
- August 6, 2016: Workshop 1 (200 participants)
- October 8, 2016: Workshop 2 (150 participants)
- November 2016 and March 2017: Joint Commission and Council regarding land use and circulation alternatives
- May 15, 2017: EIR Scoping Meeting



- August 21, 2017: Draft EIR released (45-days) to October 4, 2017
- September 14, 2017: Public hearing with Commission
 - City received numerous comments, including questions regarding the adequacy of the traffic analysis that included the Farmers Lane extension project
- October 8, 2017: Wildfires began and Southeast Greenway project was put on hold
- November 2018: Updated traffic analysis completed



- February 28, 2019: Revised Draft EIR released (45-days) to March 13, 2019
- February 14, 2019: Public hearing with Commission
- Early Spring 2019: Release Final EIR
- Late Spring/Early Summer: Consider certification of the EIR and approval of the project



Revised Draft EIR Background

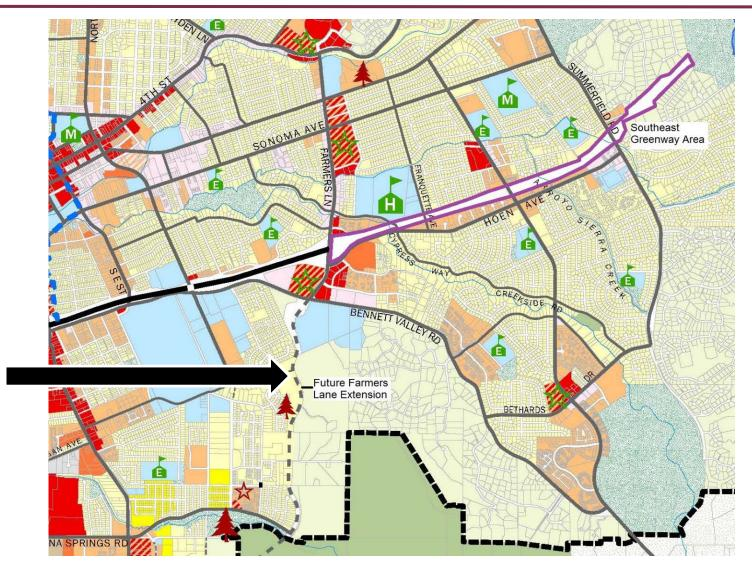
- Future traffic conditions include planned roadway improvements, including Farmers Lane extension
- The Draft EIR evaluated:
 - ✓ Future no Project (With Farmers Lane Extension)
 - Future plus Project (With Farmers Lane Extension)
- Comments on Draft EIR requested new traffic analysis for future conditions without Farmers Lane extension
- Revised Draft EIR evaluated:

Future no Project (Without Farmers Lane Extension)
Future plus Project (Without Farmers Lane Extension)



General Plan Map showing Farmers Lane Extension

Revised Draft EIR





Revised Draft EIR Revised Sections - Conclusions

Transportation and Circulation (Chapter 4.13)

- Future plus Project (Without Farmers Lane Extension)
 - Without Farmers Lane Extension the intersection of Farmers Lane/State Route 12 eastbound off-ramp and the Hoen Avenue Frontage Road would operate unacceptably at level of service or "LOS" E during PM (evening) peak hour
 - Impacts would remain significant and unavoidable





Revised Draft EIR Revised Sections - Conclusions

Transportation and Circulation (Chapter 4.13)

PEAK HOUR INTERSECTION LEVELS OF SERVICE PM PEAK HOUR

	Existing				With Farmers Lane				Without Farmers Lane			
	Existing		Existing + Project		Future		Future + Project		Future		Future + Project	
Intersection Farmers Lane/SR 12	Delay	LOS	Delay	LOS	Delay	LOS	Delay	LOS	Delay	LOS	Delay	LOS
EastBound Off- ramp-Hoen Avenue Frontage Road	57.2	E	66.8	E	45.0	D	52.5	D	66.8	E	74.8	E



Revised Draft EIR Revised Sections - Conclusions

- Noise (Chapter 4.10)
 - No roadway segments would experience greater than 3 decibels increase over existing conditions
 - ✓ Impacts would remain *less than significant*



Revised Draft EIR Notification

- 1/8 page ad in the Press Democrat
- Mailed to property owners and tenants within 500 feet, and other interested parties and agencies
- Posted at City Hall
- Posted on the project websites (<u>planthegreenway.com</u> and <u>srcity.org/2571/Southeast-Greenway</u>)
- Posted on the City's social media
- Emailed to the project distribution list
- Posted at the County of Sonoma
- Provided to the State for distribution to agencies



- Review Revised Draft EIR and hold a public hearing
- Receive public comments and provide Commission comments on the Revised Draft EIR
- At a subsequent meeting, Commission will consider making recommendations to Council:
 - ✓ Certification of Final EIR
 - Adoption of amendments and Rezoning, including Statement of Overriding Considerations



Recommendation

The Planning and Economic Development Department recommends that the Planning Commission:

- Conduct a public hearing
- Provide comments on Revised Draft EIR



- Submit Comments on the Revised Draft EIR by 5 p.m. on March 13, 2019:
 - Mail to: Jessica Jones
 City of Santa Rosa
 100 Santa Rosa Avenue, Room 3
 Santa Rosa, CA 94504
 - Email: <u>JJones@srcity.org</u>

"Southeast Greenway EIR" in subject line



Questions

Jessica Jones Supervising Planner Planning and Economic Development <u>jjones@srcity.org</u> (707) 543-3410