



20 February 2018 Santa Rosa, California



ROSELAND VILLAGE NEIGHBORHOOD CENTER

Programming & Conceptual Architecture

Neighborhood Context Map





ILLUSTRATIVE PLAN

LEGEND

- 1) LAWN AREA WITH BERMS
- 2 DINING AREA TREE ALLEE
- 3 PLAY AREA / TREE GROVE
- 4 SHADED PLAZA
- 5 PLANTER SEAT WALLS / ROAD BUFFER
- 6 FOOD TRUCK & OPEN AIR MARKET

RELEVANT IMAGERY



VERSATILE PLAY ELEMENTS



PLAY AREA W/ INTERACTIVE ART

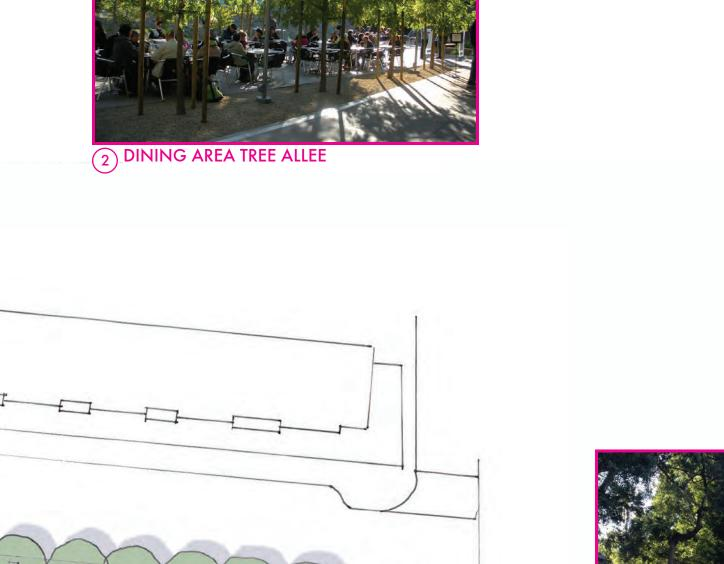


UNIVERSAL PLAY SPACES



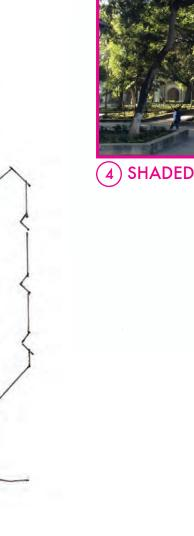
1 LAWN AREA WITH BERMS





3 TREE GROVE

(4) SHADED PLAZA





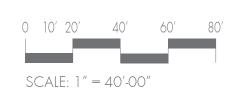


landscape architecture and planning sacramento | santa rosa | san francisco

SCHEMATIC DESIGN PRESENTATION • OPTION A: LINEAR ROSELAND PLAZA



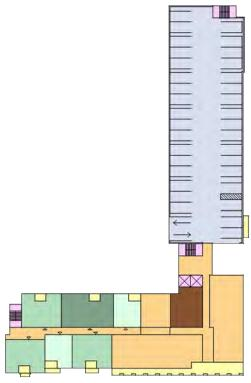




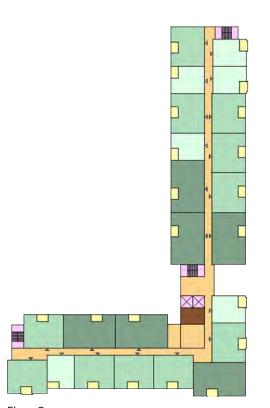


	Area (GSF)						
Space Designation	Floor 1	Floor 2	Floor 3	Floor 4	Total	% of Total	
Apartment Units	4,915	19,957	19,957	19,957	64,786	61.3%	
Common Space	6,857	3,874	3,874	3,874	18,479	17.5%	
Limited Common Space (Balconies)	1,420	1,401	1,353	1,336	5,510	5.2%	
Vertical Penetrations	793	793	793	793	3,172	3.0%	
Building Storage	853	273	273	273	1,672	1.6%	
Tuck-Under Parking	12,063	0	0	0	12,063	11.4%	
Total	26,901	26,298	26,250	26,233	105,682	100%	
Leasable Space (GSF)	4,915	19,957	19,957	19,957	64,786	-	
Efficiency	18.3%	75.9%	76.0%	76.1%	61.3%	-	

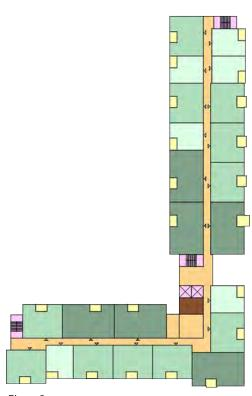
		Unit Count									
	Unit	Floor 1	Floor 1 Floor 2 Floor 3 Floor 4 Tota								
1	IA	2	6	6	6	20					
	2A	3	11	11	11	36					
3	3A	1	6	6	6	19					
7	Total	6	23	23	23	75					



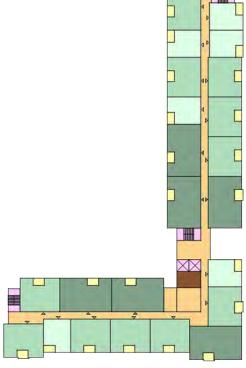




Floor 3



Floor 2



Floor 4

Building A - Summary



South Elevation



East Elevation



Building A - Conceptual Elevations



North Elevation



West Elevation



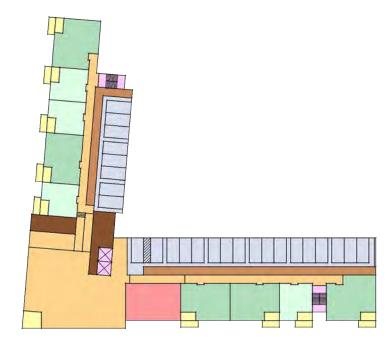
Building A - Conceptual Elevations



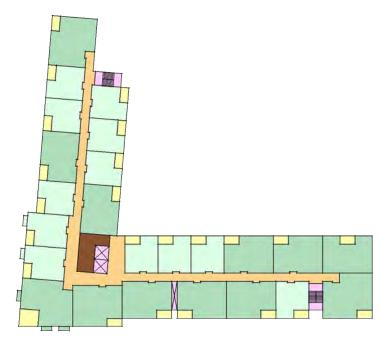


	Area (GSF)						
Space Designation	Floor 1	Floor 2	Floor 3	Floor 4	Total	% of Total	
Apartment Units	7,101	18,574	18,574	17,448	61,697	63.4%	
Commercial Space	1,080	0	0	0	1,080	1.1%	
Common Space	6,344	2,925	2,925	2,920	15,114	15.5%	
Limited Common Space (Balconies)	1,335	1,694	1,694	2,708	7,431	7.6%	
Vertical Penetrations	587	670	670	670	2,597	2.7%	
Leasable Storage	1,656	0	0	0	1,656	1.7%	
Building Storage	932	416	416	416	2,180	2.2%	
Tuck-Under Parking	5,633	0	0	0	5,633	5.8%	
Total	24,668	24,279	24,279	24,162	97,388	100%	
Leasable Space (GSF)	9,837	18,574	18,574	17,448	64,433		
Efficiency	39.9%	76.5%	76.5%	72.2%	66.2%	-	

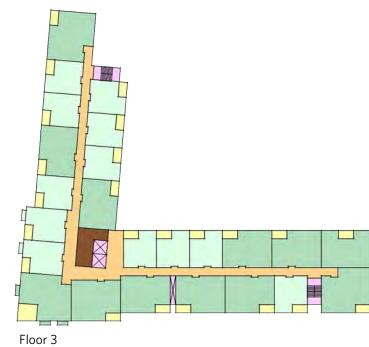
		Unit Count							
	Unit	Floor 1	Floor 1 Floor 2 Floor 3 Floor 4 Tot						
	1A	4	10	10	10	34			
	1A+	0	2	2	2	6			
	2A	3	7	7	7	24			
	2A+	0	1	1	0	2			
	2B	0	1	1	1	3			
	2C	2	2	2	2	8			
	2D	0	1	1	1	3			
	Total	9	24	24	23	80			



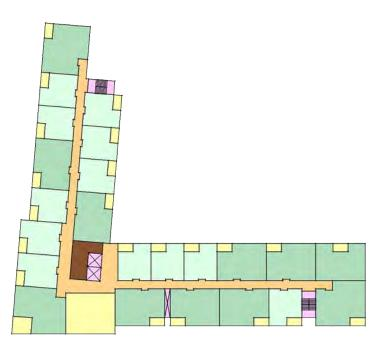
Floor 1



Floor 2



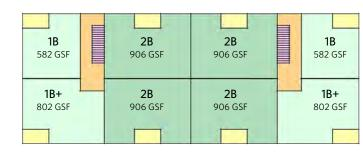
Floor 4



Building B1 - Summary

	Area (GSF)					
Space Designation	Floor 1	Floor 2	Floor 3	Total	% of Total	
Apartment Units	2,976	6,392	6,392	15,760	69.5%	
Commercial Space	0	0	0	0	0.0%	
Common Space	484	484	484	1,452	6.4%	
Limited Common Space (Balconies)	264	528	528	1,320	5.8%	
Vertical Penetrations	156	156	156	468	2.1%	
Leasable Storage	548	0	0	548	2.4%	
Building Storage	0	0	0	0	0.0%	
Tuck-Under Parking	3,132	0	0	3,132	13.8%	
Total	7,560	7,560	7,560	22,680	100%	
Leasable Space (GSF)	3,524	6,392	6,392	16,308	-	
Efficiency	46.6%	84.6%	84.6%	71.9%	-	

Unit	Floor 1	Unit GSF			
1B	2	2	2	6	582
1B+	0	2	2	4	802
2B	2	4	4	10	906
Total	4	8	8	20	-



Floor 3



Floor 2

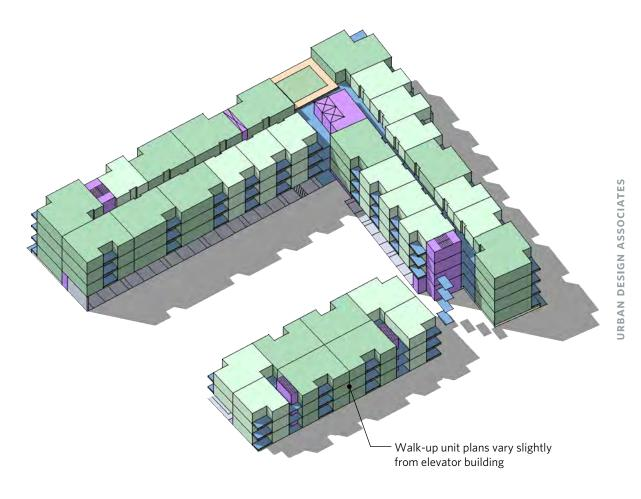


Floor 1

Building B2 - Summary



Building B1 Program		Building B2 Program	
Unit 1A (1 BR)	34	Unit 1B (1 BR Walk-Up)	6
Unit 1A+ (1 BR)	6	Unit 1B+ (1 BR Walk-Up)	4
Unit 2A (2BR)	24	Unit 2B (2 BR Walk-Up)	10
Unit 2A+ (2BR)	2	Total Units	20
Unit 2B (2BR)	3		
Unit 2C (2BR)	8	Surface Parking	95
Unit 2D (2BR)	3	Covered Parking	36
Total Units	80	Total Parking	131



Buildings B1 & B2 - Site Plan



West Elevation




South Elevation



Building B1 - Conceptual Elevations



East Elevation



North Elevation



Building B1 - Conceptual Elevations



North Elevation



East Elevation



Building B2 - Conceptual Elevations: Option A





South Elevation West Elevation



North Elevation East Elevation



Mercado - Conceptual Elevations



Mercado - East Elevation Perspective



Mercado - West Elevation Perspective







