Santa Rosa City Code

Up Previous Next Main Search Print No Frames

Title 20 ZONING

<u>Division 2 Zoning Districts and Allowable Land Uses</u> Chapter 20-28 COMBINING DISTRICTS

20-28.100 Resilient City (-RC) combining district.

- A. Purpose. The -RC combining district is intended to facilitate the reconstruction and resilience of areas impacted by the Tubbs and Nuns fires of October 2017.
- B. Applicability. The -RC combining district shall apply to properties within the Santa Rosa City limits that were impacted by the Tubbs and Nuns fires of October 2017, as set forth in subsection C. The -RC combining district may be combined with any primary zoning district established by Section 20-20.020 (Zoning Map and Zoning Districts).
- C. Locations of combining district. The standards of this section shall apply to all properties directly impacted by the Tubbs and Nuns fires, as follows:
 - 1. Coffey Park area. Residential and non-residential parcels generally bounded by the City jurisdictional boundary to the north, Piner Road and Pinercrest Drive to the south, Piner Creek to the east, and the SMART rail corridor and Waltzer Road to the west, as depicted in Figure 2-18, Coffey Park Area.

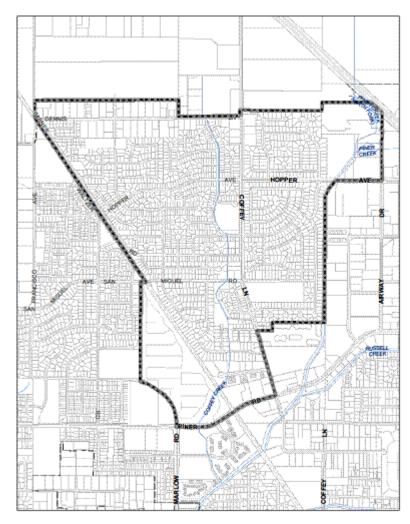


Figure 2-18 - Coffey Park Area

2. Highway 101 Corridor/Roundbarn area. Residential and non-residential parcels generally bounded by the City jurisdictional boundary to the north, Piner Road and Bicentennial Way to the south, Fountaingrove Parkway/Bicentennial Way and Roundbarn Boulevard to the east, and Piner Creek and Airway Drive to the west, as depicted in Figure 2-19, Highway 101 Corridor/Roundbarn Area.

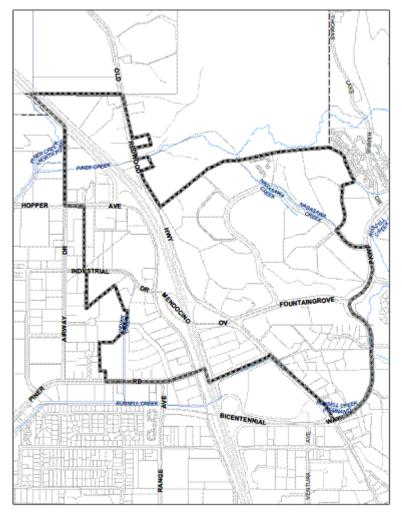


Figure 2-19 - Highway 101 Corridor/Roundbarn Area

3. Fountainview area. Residential and non-residential parcels generally bounded by Fountaingrove Parkway to the north, Lake Park Drive to the south, Altruria Drive, Glenview Place and Kelsey Knolls to the east, and Bicentennial Way and Fountaingrove Parkway to the west, as depicted in Figure 2-20, Fountainview Area.

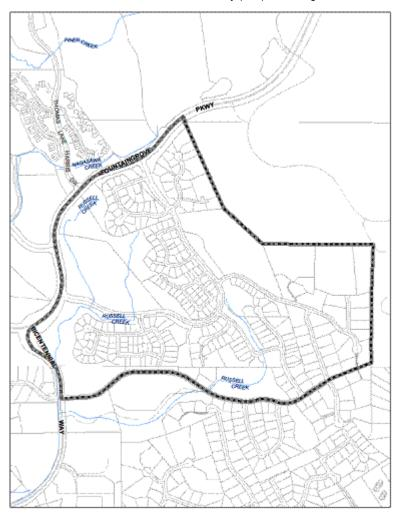


Figure 2-20 – Fountainview Area

4. Fountaingrove area. Residential and non-residential parcels generally bounded by the City jurisdictional boundary to the north, east and west, and Fountaingrove Parkway, Keysight Technology campus and Chanate Road to the south, as depicted in Figure 2-21, Fountaingrove Area.

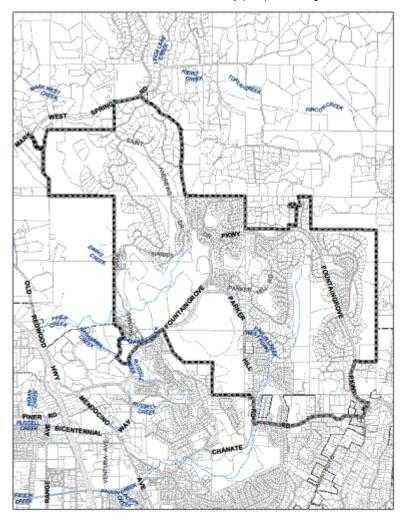


Figure 2-21 – Fountaingrove Area

5. Montecito Heights area. Residential and non-residential parcels generally bounded by the City jurisdictional boundary to the north and west, Badger Road to the south, and Calistoga Road to the east, as depicted in Figure 2-22, Montecito Heights Area.

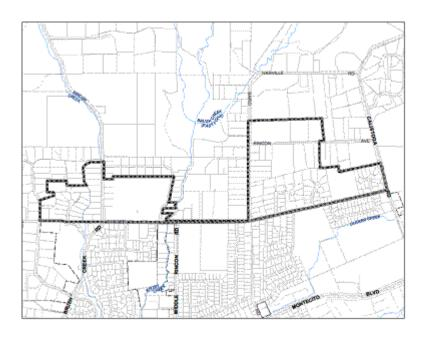


Figure 2-22 – Montecito Heights Area

6. Oakmont area. Residential and non-residential parcels generally bounded by the City jurisdictional boundary to the north, south and east, and Melita Road to the west, as depicted in Figure 2-23, Oakmont Area.

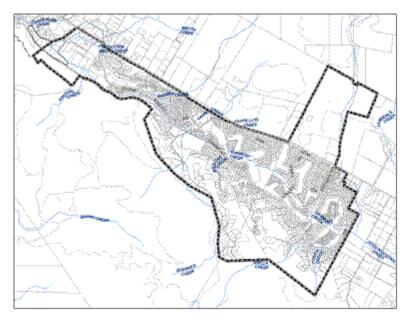


Figure 2-23 - Oakmont Area

- D. Reconstruction and repair of damaged structures and allowed land uses.
 - 1. Reconstruction and repair of damaged or destroyed structures within the -RC combining district shall be consistent with all applicable zoning regulations and General Plan land use designations in effect as of the date of declaration of local emergency (October 9, 2017), with the exception of nonconforming uses, addressed in subsection (D)(5).
 - 2. All building permit applications within the -RC combining district shall be prioritized over building permits in other areas of the City.
 - Demolition of damaged structures. Building permit applications for the demolition of damaged structures within the -RC combining district shall receive expedited review. All fees for demolition permits shall be waived.
 - 4. Reconstruction of conforming structures. Conforming residential or non-residential structures within the -RC combining district may be reconstructed as originally permitted (including permitted additions), but shall comply with State and local building, fire and other State and local code standards in effect at the time of building permit application. All permit review for such structures shall be as follows:
 - a. Building permit applications for structures replicating the original footprint and building height, including permitted additions, and meeting current State and local building and fire code standards shall receive expedited review. No impact fees are applicable.
 - b. Building permit applications for replacement structures that vary from the originally permitted footprint or building height, and that meet current State and local building and fire code standards, will be processed based on application submittal date. No impact fees are applicable.
 - 5. Reconstruction of legal nonconforming structures. Notwithstanding Zoning Code Section <u>20-61.030(B)</u>, structures within the -RC combining district that were legally established, but do not conform to current City standards, and have been damaged or destroyed may be reconstructed or repaired in-kind, meeting current State and local building and fire code standards, provided that:
 - a. The building is reconstructed in the same configuration, square-footage, height, and use as originally permitted (including permitted additions); and

- b. Building overhangs in public and private easements.
 - (1) Public easements. Any portions of the building overhanging into an existing public service or access easements are determined by the City Engineer, Director of Planning and Economic Development, to have existed prior to the October 2017 fires, and no expansion of the pre-existing encroachment is proposed. The City Engineer will render a final determination regarding the approval of the easement encroachment in consultation with the Director of the City Department that is charged with the responsibility for any and all City activities within the easement area, and
 - (2) Private easements. Any portions of the building overhanging into an existing private service or access easements are determined by the City Engineer, Director of Planning and Economic Development, to have existed prior to the October 2017 fires, and no expansion of the pre-existing encroachment is proposed. The City Engineer will render a final determination regarding the approval of the easement encroachment upon receiving written permission from the easement beneficiaries supporting the encroachment, and
 - (3) Required covenant. The property owner(s) shall execute and record a covenant acknowledging that the City shall have no obligation, responsibility, or liability for the repair, replacement, erection, installation, or reconstruction of any portions of the structure overhanging a public service easement that are damaged or removed by the City as part of the installation, repair or maintenance of public utilities within or around the easement corridor, and
- c. Repair or reconstruction shall commence within three years of the date of declaration of local emergency (October 9, 2017), by October 9, 2020, and be diligently pursued to completion.
- 6. Continuance of nonconforming uses. Notwithstanding Zoning Code Section <u>20-61.020(D)</u>, legal nonconforming uses of structures within the -RC combining district that have been damaged or destroyed may be reconstructed or repaired in-kind, meeting current building and fire code standards, and reoccupied with a similar or less intense use, provided that:
 - a. Enlargement or expansion of the use is not allowed; and
 - b. Repair or reconstruction shall commence within three years of the date of declaration of local emergency (October 9, 2017), by October 9, 2020, and be diligently pursued to completion. If reoccupancy does not commence within six months of the issuance of a certificate of occupancy, the legal non-conforming status shall terminate and the property shall thereafter be subject to all current City Codes.
- 7. Accessory dwelling units.
 - a. General provisions. Notwithstanding other provisions of this Zoning Code, an accessory dwelling unit within the -RC combining district may be constructed and occupied prior to the construction of a single-family dwelling on the same parcel.
 - b. Internal conversions. If a reconstructed residence is built to the previously permitted dimensions, without changing the footprint or square-footage of the original residence, an accessory dwelling unit may be incorporated into the interior, consistent with State law, and shall receive expedited review. The extent of the accessory dwelling unit shall be identified in the building permit submittal. No impact fees are applicable.
 - c. Detached accessory dwelling unit. Construction of a new detached accessory dwelling unit shall be allowed with reconstruction of a single-family dwelling. Building permit applications for the new detached accessory dwelling unit will be processed based on application submittal date. Impact fees for new detached accessory dwelling units shall be as follows, or as otherwise approved by Council:

Unit Size (Square Feet) Larger Than Up To Unit Impact Fees Assessed Unit Impact Fees Assessed 750 750 950 25%

951 1,200 50%

- 8. Temporary housing. Temporary structures for habitation within the -RC combining district, including trailers, recreational vehicles, manufactured homes, tiny homes, and similar configurations are permitted on residential and non-residential parcels with a building permit. Water, wastewater and electrical service shall be available on the site proposed for temporary housing structures unless an alternative source is approved by Santa Rosa Water.
 - a. Water To protect the public water system, the appropriate approved backflow device shall be required. Initial testing certification of backflow devices is required and shall be performed by an entity as determined by the Director of Santa Rosa Water. Permit and connection fees shall be waived.
 - b. Wastewater To protect public health, connection to the wastewater system is required. The Director of Santa Rosa Water will determine the appropriate connection requirement. Permit and connection fees shall be waived.

A building permit application shall be issued administratively for temporary housing. All temporary structures shall be removed from the site prior to issuance of a certificate of occupancy for a permanent residence on site, or within three years of building permit issuance, whichever is sooner. Application processing, review and inspection fees shall be waived. No impact fees are applicable.

- E. Planned development zoning districts. Properties within the -RC combining district that have a base zoning district of planned development shall comply with the development standards of the policy statement for that district. Where the development standards in the policy statement are silent, or inconsistent with the current Zoning Code, the implementing standard zoning district consistent with the General Plan land use designation for the parcel(s) may be utilized, subject to the determination of the Director of Planning and Economic Development. Any required discretionary planning permits, including, but not limited to, conditional use permit, design review or hillside development permit, are hereby subject to review and approval by the Director of Planning and Economic Development. Discretionary planning permit fees shall be waived.
- F. Hillside development. New structures within the -RC combining district designed in compliance with development standards set forth in Zoning Code Chapter 20-32, Hillside Development, that would otherwise be subject to Zoning Administrator or Planning Commission review for hillside development, are hereby subject to review and approval by the Director of Planning and Economic Development. Hillside development application fees shall be waived.
- G. Design review. New structures within the -RC combining district that are designed in compliance with development standards pursuant to Zoning Code Chapter 20-52 that would otherwise be subject to Zoning Administrator or Design Review Board review pursuant to Zoning Code Section 20-52.030, are hereby subject to review and approval by the Director of Planning and Economic Development. Design review application fees shall be waived.
- H. At least 10 calendar days prior to taking action on any design review or hillside development permit applications for replacement structures that vary from the originally permitted footprint or building height, the Director of Planning and Economic Development shall notify, by mail, all persons or entities as set forth in Section 20.66.020(C)(1). No public hearing shall be required.
- I. Final map requirements. New structures within the -RC combining district that would otherwise be subject to discretionary review with public hearing per the conditions of a Final Subdivision Map, are hereby subject to review and approval by the Director of Planning and Economic Development. Applicable discretionary permit application fees shall be waived.
- J. Land use, zoning or related Code provisions not addressed. Other than City Code provisions within the jurisdiction of the Director of Santa Rosa Water or the Board of Public Utilities, the Director of Planning and Economic Development shall have the authority to make determinations regarding the applicability of any land use, zoning or related City Code provision not addressed in this chapter.
- K. Duration of -RC combining district. Notwithstanding any other provision of the City Code, the provisions of the -RC combining district shall control and prevail for a period of three years from the date of declaration of local emergency (October 9, 2017), until October 9, 2020, unless otherwise amended by subsequent action of the Council.

(Ord. 2018-015 § 3; Ord. 2017-018 § 3)

View the <u>mobile version</u>.