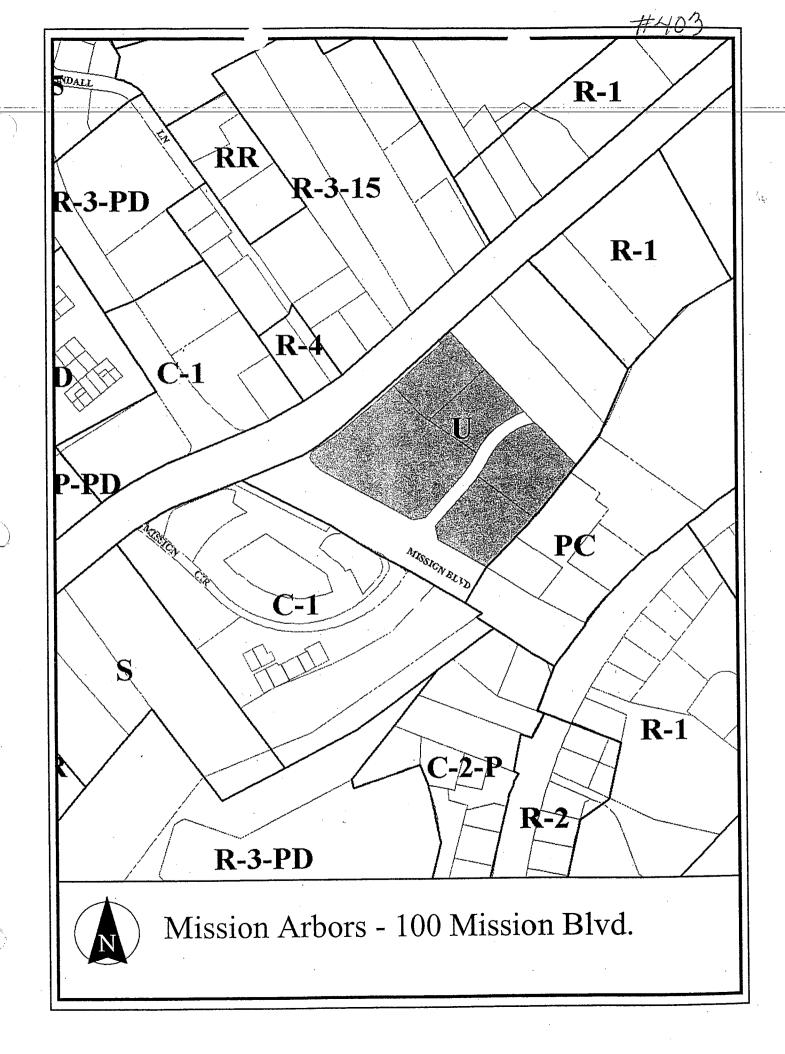
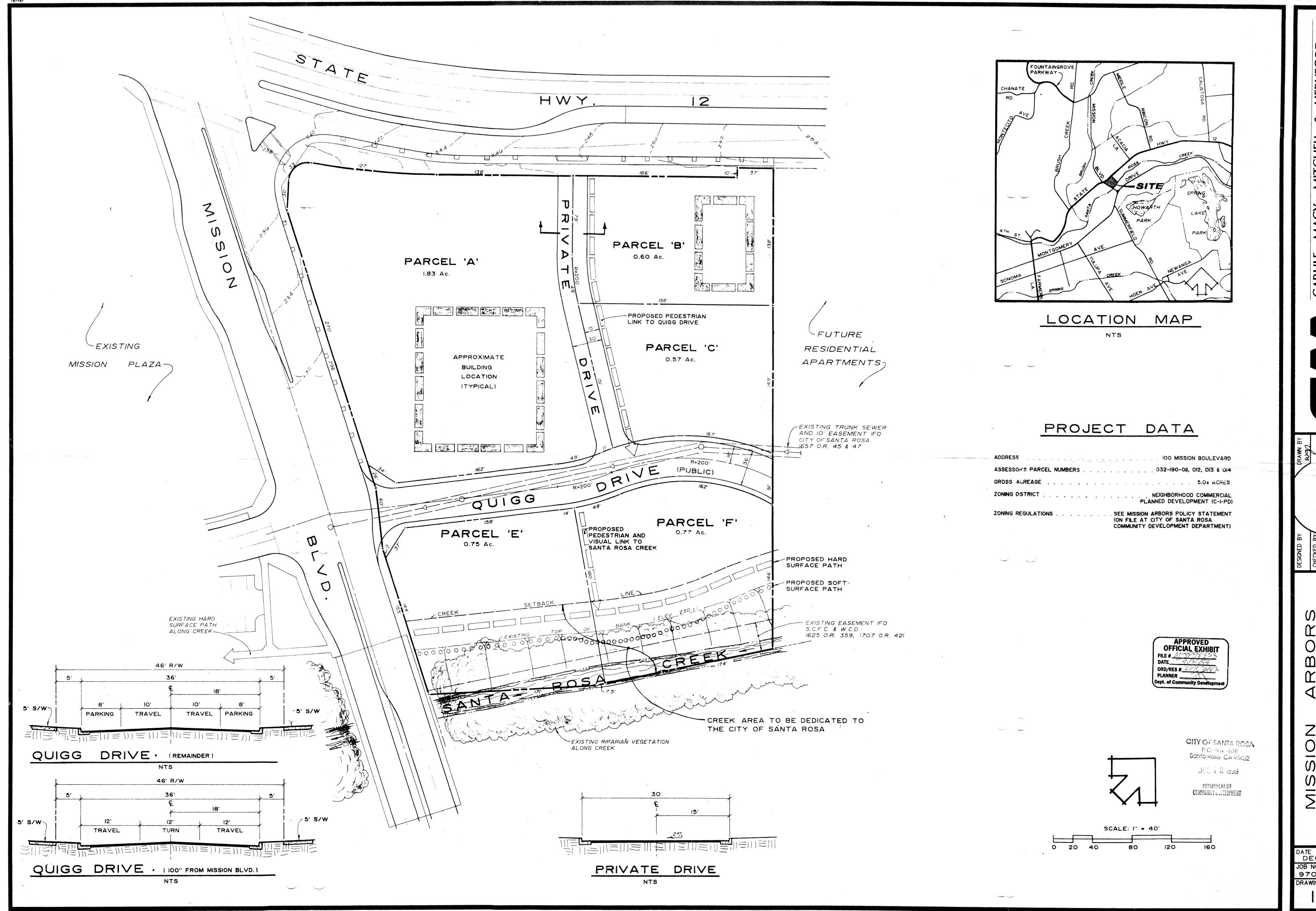
Attachment 9

PD Zoning District: C-1-PD							PD Number: 493							
Project Name			ربيدر	0 V1	) . s. !	Jou	<u> 7</u>							
Location:		10		الريميكم			•							
Development	Plan D	ated:	10	18	98			_	<b></b>	_				
Policy Statem			-	7 / 6	7 <i>G</i>		0	rd #_	344	2			٨	,
Project Description: Regarding to control uses y provide design interia for retails office uses														
			_d	<u> </u>	9~	1 rut	المداده	10	Bri		- E	عن المرا	2 23	20
Units:					_						` ,			
Acreage:	Acreage:				C	Connercial + office								
Density:	Density:				+ office									
Setbacks:	Setbacks: Main					Accessory								
Subcategory	A	В	С	D	E	F		A	В	С	D	Е	F	
Garage Face														
Front														
Rear														
Interior														
Left Side														
Right Side														
Exterior Side														
Main Ht	45													
2 <sup>nd</sup> Unit Ht														
				0.0										
Lot Coverage:				85	90		-							
Required Parki	ng:													
Covered/Uncovered:														
On street:														
Fences/Hedges:														
Other:							_							

PD DISTRICT NO. 403

one
lone





CARLILE, MACY, MITCHELL & HERYFOR CIVIL ENGINEERS • URBAN PLANNERS • LAND SURVEYORS • LANDSCAPE ARC

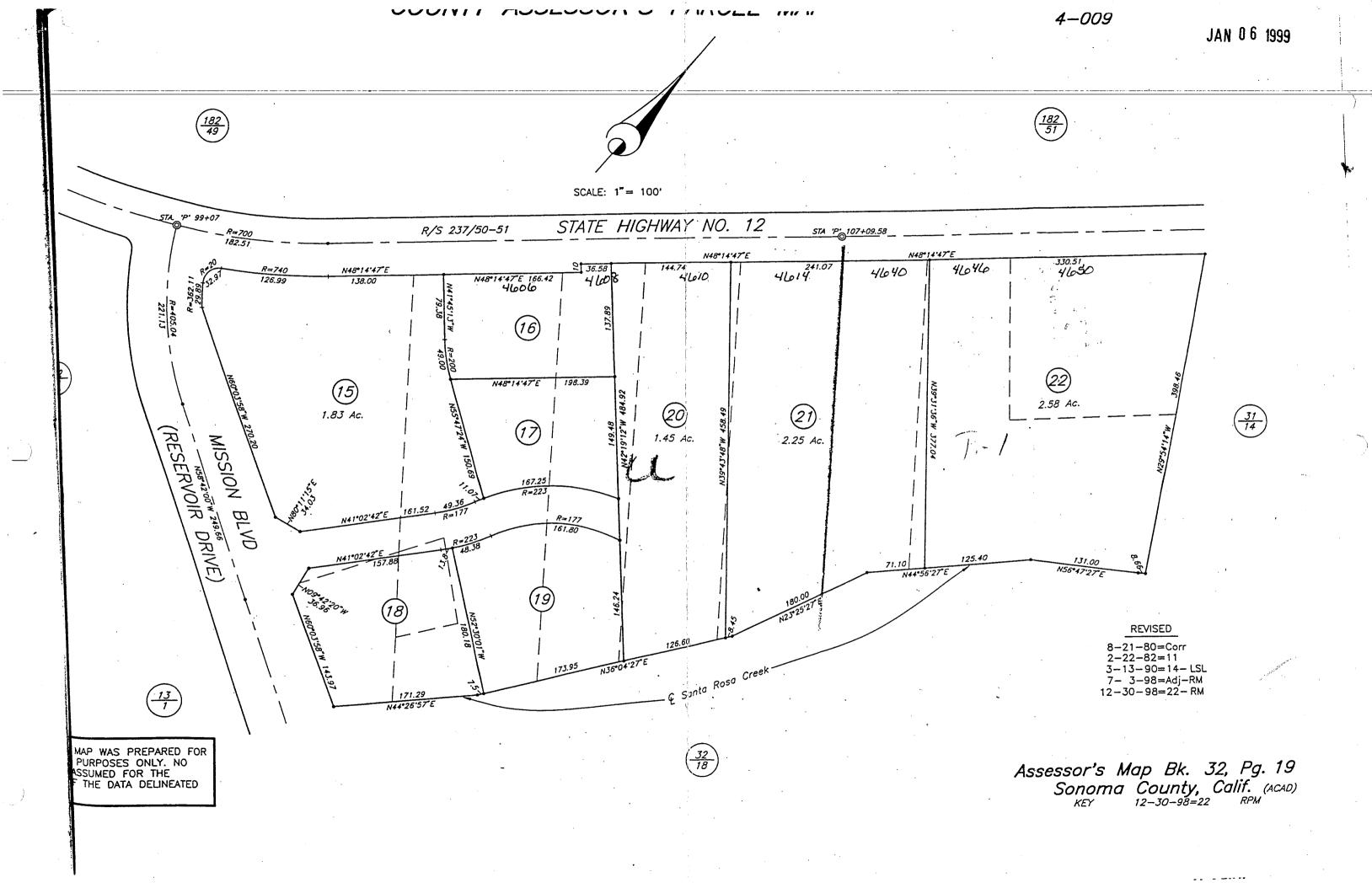
DATE

CHECKED BY

ARBORS

MISSIM

DATE DEC. 1998 JOB NO. 97023.0003 DRAWING NUMBER



# CARLILE . MACY

CIVIL ENGINEERS
URBAN PLANNERS
LAND SURVEYORS
LANDSCAPE ARCHITECTS



CITY OF SANTA ROSA P.O. Box 1678 Santo Rosa, CA 95402

717916 1003

CEPARTMENT OF COMMUNITY DECIDENT

# POLICY STATEMENT

Mission Arbors 100 Mission Boulevard APN: 032-190-011, 012, 013, 014 (portion) July, 1999

### **PURPOSE**

The purpose of the Mission Arbors Neighborhood Commercial, Planned Development zoning designation (C-1-PD) is to:

- Limit the variety of uses allowed at this location, and encourage land uses which complement the site's creekside setting.
- Establish a shared vehicular and pedestrian circulation system.
- Provide linkages to the Santa Rosa Creek trail and undeveloped land to the east.
- Allow for shared parking opportunities to minimize the amount of paved surfaces.
- Establish design criteria for development adjacent to the creek.

The five (5) acre vacant project site is located at the southeast corner of Mission Boulevard and Highway 12. Existing site features include:

- A sewer main which is parallel and approximately 200' to the north of Santa Rosa Creek.
- Public road right-of-way (Quigg Drive) parallel to Santa Rosa Creek.
- Santa Rosa Creek along the project's southerly boundary.
- One heritage oak tree, located near the northwest property corner in Cal-Trans right-of-way.

Site terrain ranges in elevation from 215' at Santa Rosa Creek to 247' at the northeast project corner. The central portion of the site, where most development would occur, is 230' to 235' in elevation. Highway 12 rises easterly from 240' to 250' along the project's frontage.

The site contains five (5) legal lots (Parcels A, B, C, E, F).

### **PROJECT STANDARDS**

# Principle Permitted Uses.

Parcel A		Parcels B, C	Parcels E, F
(1)	Retail stores and shops	(1) Professional offices and	(1) None.
	conducted wholly	services of all types	
	within a building not to	(2) Banks and financial	
	exceed 20,000 square	institutions	
	feet, including drug		
	stores; but not		
	including secondhand	,	
	stores, convenience		
	markets, liquor stores,	,	
	or taverns		
(2)	Prescription pharmacies		

# Conditionally Permitted Uses.

Parcel A		Parcels B, C	Parcels E, F(See Note 1.)			
(1) (2)	Drive-through facilities accessory to permitted uses Outdoor sales accessory to permitted uses	<ol> <li>(1) Drive-through facilities accessory to permitted uses</li> <li>(2) Day care centers</li> <li>(3) Medical offices, clinics</li> <li>(4) Office/residential mixed use buildings</li> <li>(5) Parking Lots</li> </ol>	(1) (2) (3) (4)	Restaurants, including walk-away, excluding drive-thru and fast food facilities Cafes and coffee shops Retail bakeries Other similar food serving uses as determined by the		
	ı	(6) Coffee Shop - Counter Ordering		Planning Commission		

### Note 1.

Any use established on Parcels E/F shall require a Conditional Use Permit approved by the Planning Commission. Subsequent re-occupancy of the building with the same or less intense use may be approved by the Director of Community Development.

Minimum Lot Area & Dimensions:

None

**Building Height:** 

45 feet

Maximum Lot Coverage:

85%

#### Setbacks:

Parcels A & B: As shown on Development Plan.

Parcels C, E, & F: As approved with future Conditional Use Permit and/or Design Review approval, with the exception that a 10' setback to any adjacent "R" district shall be maintained.

# Parking:

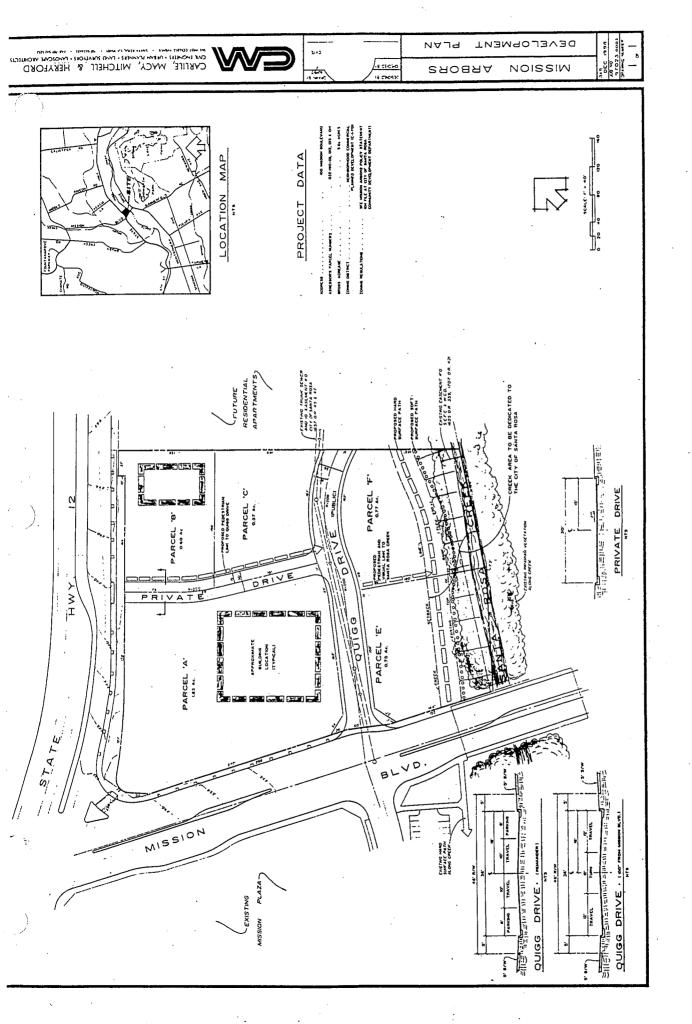
On-site parking shall be in accordance with Chapter 20-04 of the Santa Rosa Zoning Code, with the following variations:

- 1. The minimum parking ratio for the entire five (5) acre site shall be the shopping center standard of one (1) space per 250 square feet.
- 2. Reductions for shared parking between complementary uses (ex: restaurant/office, commercial/office/residential) may be considered through a Conditional Use Permit process; per the parking provisions of the zoning code.
- 3. Easements for shared parking are required.

# CREEKSIDE PARCEL DESIGN CRITERIA (FROM SANTA ROSA CREEK DESIGN GUIDELINES):

### Site planning.

- 1. Development of plans along the creek corridor shall be designed to preserve and incorporate the creek as an asset into the development.
- 2. Orient development, views, and outdoor spaces to the creek corridor.
- 3. Buildings shall be laid out to maintain and promote views to the creek from adjacent properties.
- 4. Outdoor spaces shall be designed with landscaped pedestrian links and bike path to creek trails.



- 5. Provide site furnishings such as bike racks, signage, benches, public areas, and lighting to accentuate the trail, the business and public access.
- 6. Consolidate trash, recyclables, utility and loading area on the site and incorporate into architecture. Avoid visibility from the creek of such accessory structures.

### Parking/Vehicular Circulation.

- 1. Parking should be consolidated to the sides of the parcel and screened from off-site views.
- 2. Promote the opportunity to consolidate side parking areas between multiple parcels through the use of easements.

#### Pedestrian Circulation.

- 1. Develop strong pedestrian links to commercial entrances from parking areas and creek trails for people of all abilities.
- 2. Use architectural features, plantings, and special paving materials to aid in defining entrances.
- 3. Enhance pedestrian activity along the creek and at business entry points by widening trail width and providing additional site furnishings or extension of building architecture (trellis, waterproof awnings, etc., )
- 4. Use canopy trees to shade outdoor spaces and paths of travel. In hardscape areas use 4' minimum tree wells with grates or granite square cobbles with root aeration tubes and irrigation systems to promote healthy growth and longevity.

#### Architecture.

- 1. Buildings shall be oriented toward the creek with pedestrian connections provided from creekside paths to individual buildings located along the creek.
- 2. Buildings shall be sited and designed to take advantage of creek views.
- 3. Multi-story buildings must be stepped back from the creek. Single stories only are permitted directly adjacent to the creek.
- 4. Permanent screening integrated into the architecture of the building must be constructed for trash, storage and service/loading areas visible from the creek corridor.

- 5. Building architecture should enhance the pedestrian use of the creek with pedestrianscaled architectural elements on the side facing the creek. These elements could include recessed entries, arbors, display windows, awnings and signage as appropriate to the use of the building. Large areas of blank exterior walls are undesirable.
- 6. Outdoor spaces between the creek and buildings facing the creek are required Outdoor space must be equivalent to a minimum of 5% of the building's street level square footage. Outdoor space may be in the form of a terrace, patio, yard, balcony or other usable space. Views to the creek must be provided from the outdoor space.
- 7. Landscaping between buildings and the creek should complement plant materials used in the creek greenway. Use of native riparian species is recommended. Trellises, arbors, hanging gardens, rooftop gardens and other landscape elements are encouraged.
- 8. Architectural colors and materials must complement the creek environment. Strong or dark colors are prohibited, as well as reflective finishes. The use of subdued, natural materials and colors in encouraged.

## Outdoor seating.

1. A minimum of three outdoor tables or 15% of the total number of seats (whichever is greater) shall be provided adjacent to the creek trail.

97023\PolicyState2

#### ORDINANCE NO. 3442

ORDINANCE OF THE COUNCIL OF THE CITY OF SANTA ROSA AMENDING CHAPTER 20 OF THE SANTA ROSA CITY CODE - RECLASSIFICATION OF PROPERTY LOCATED AT 100 MISSION BOULEVARD - FILE NUMBER MJP98-053

### THE PEOPLE OF THE CITY OF SANTA ROSA DO ENACT AS FOLLOWS:

Section 1. The Council finds, based on the evidence and records presented, planned development ("PD") treatment is appropriate, and that the reclassification to the C-1-PD District is appropriate for the property identified in Section 2, due to subject property's physical configuration and its location adjacent to established development.

The Council further finds and determines that the reclassification of the subject property from the U (Unclassified) District to the C-1-PD (Neighborhood Commercial Planned Development) District is consistent with the Santa Rosa General Plan in that:

- 1. The Zoning authorizes Retail and Office Land Uses in conformance with the policy of the Land Use Element of the City's General Plan in that it designates the site for Retail and Business Service and Office Land Uses.
- 2. Adequate City services can be provided for the proposed development.

The Council has reviewed and considered the approved and adopted Mitigated Negative Declaration for this project and determines that this reclassification will not have a significant effect on the environment as shown by the Mitigated Negative Declaration.

- Section 2. All conditions required by law having been satisfied and all findings with relation thereto having been made, Chapter 20 of the Santa Rosa City Code is amended by amending the "Zoning Map of the City of Santa Rosa," as described in Section 20-01.010, so as to change the classification of the hereinafter described property as follows:
- 1. Assessor's Parcels Numbered 032-190-015 through -019 are changed to the C-1-PD District.
- 2. The Development Plan dated December 8, 1998, and stamped received July 12, 1999, and the Policy Statement dated July 1999 and stamped received August 16, 1999, on file in the Department of Community Development, are approved and the same shall govern all development of the property. In addition to any other conditions that are deemed appropriate or necessary at the time a use permit or other development permit is applied for, any development approval for this property shall be expressly conditioned to require the applicant to fulfill all of the conditions set forth in Planning Commission Resolution No. 9577 adopted August 12, 1999.

Section 3. This ordinance shall take effect the 31st day following its adoption.

IN COUNCIL DULY PASSED AND ADOPTED this <u>21st</u> day of September, 1999.

(5)Mayor Condron, Councilmembers Martini, Vas Dupre, Rabinowitsh, Runyan

APPROVED:

anet Condror

NOES: (0)

AYES:

ABSENT: (0)

ABSTAIN: (2)Councilmembers Evans, Wright

ATTEST: <u>LAUUSLA Y-CA</u> Assistant City Clerk

APPROVED AS TO FORM

City Attorney