

Stony Point Flats

PRJ21-012 (DR21-023, DR21-030)

2268 Stony Point Road

September 2, 2021

Conor McKay, City Planner Planning and Economic Development



This project proposes to construct a new 50-unit affordable multifamily development on a 2.9-acre parcel with existing residential/agricultural development. The project includes the construction of bike storage, laundry facilities, tech center, fitness facilities, and playground facilities. Solar panels will be installed on top of the two main residential structures which will allow the project to operate at net zero energy in accordance with Title 24.



Project History

May 26, 2021 – Neighborhood Meeting

June 3, 2021 – Concept Design Review

June 24, 2021 – Waterways Advisory Committee (WAC) meeting continued

August 20, 2021 – Notice of Public Hearing (DRB) mailed

August 26, 2021 – WAC meeting held



2268 Stony Point Road



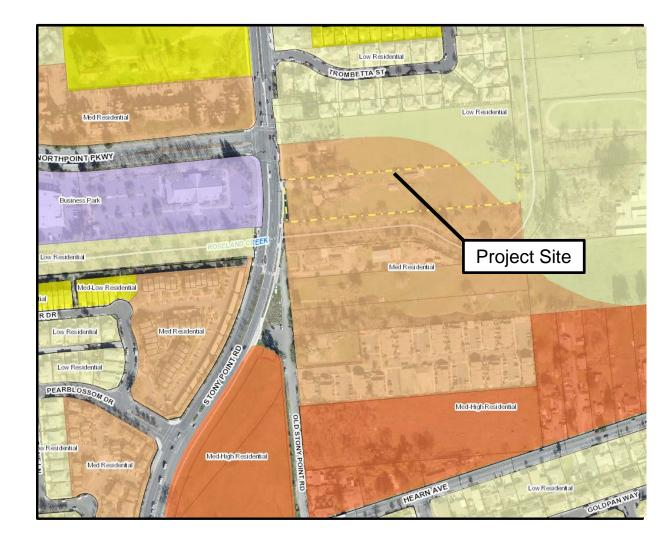


2268 Stony Point Road - Zoning Context





City of
Santa Rosa2268 Stony Point Road – General Plan Context





Stony Point Flats (aerial rendering)





Conceptual Elevations - Building A







2.Right Elevation



Conceptual Elevations - Building A





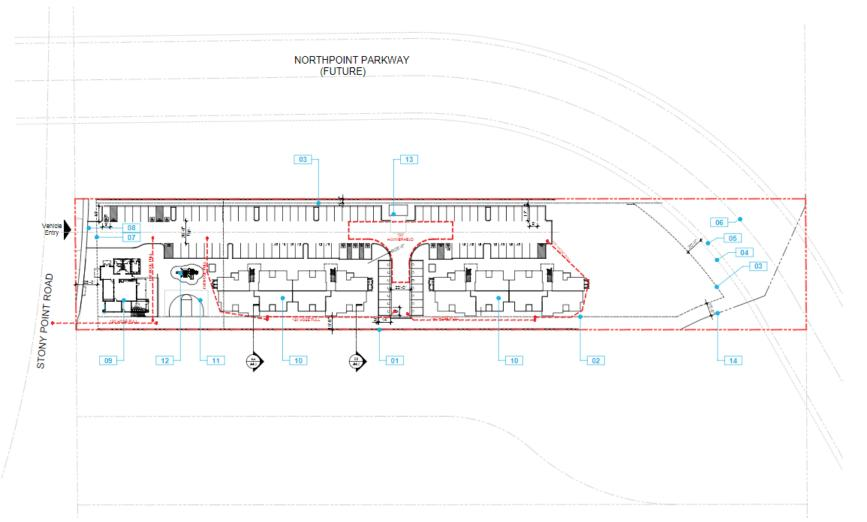


Perspective – Building A

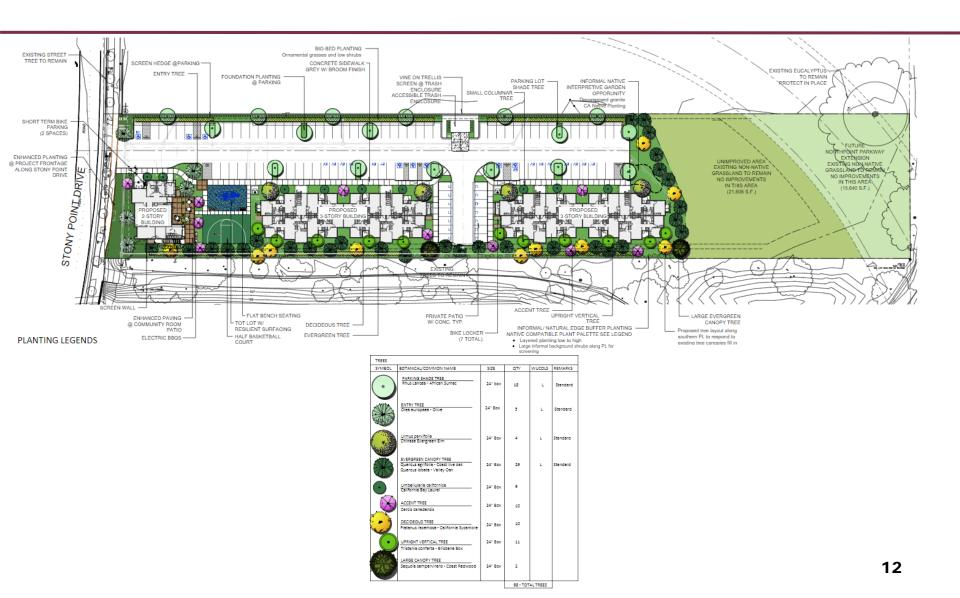




Site Plan



Stony Point Flats – Conceptual Landscape Plan

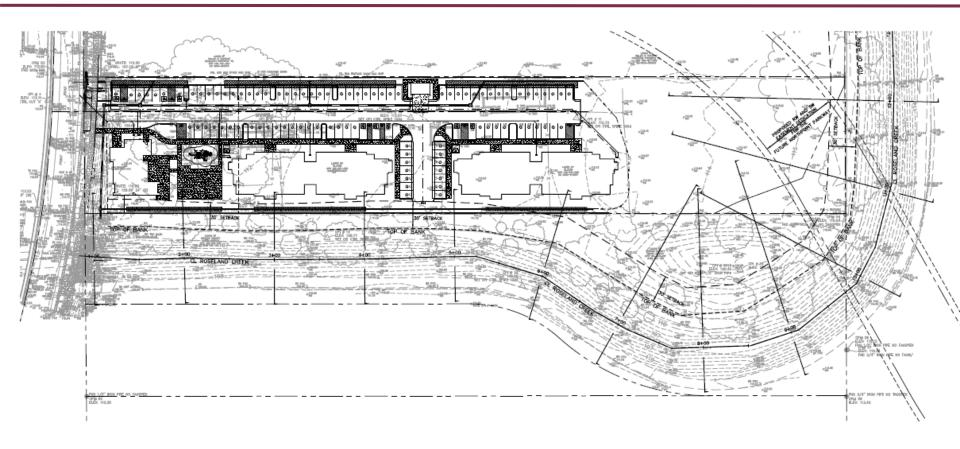


City of

Santa Rosa

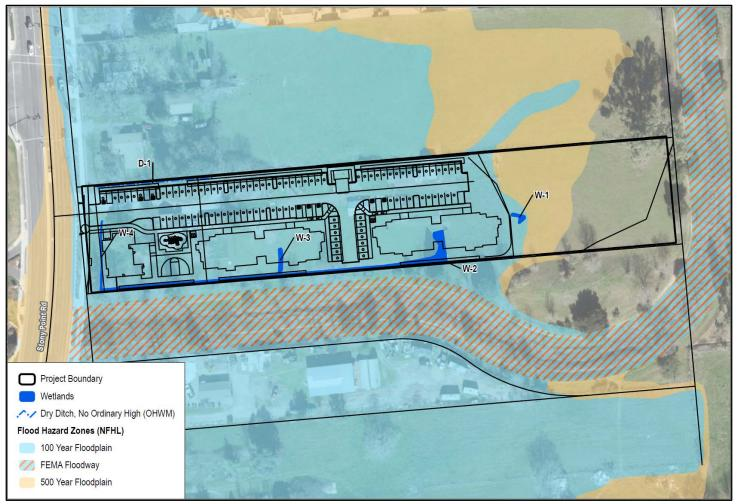


Roseland Creek



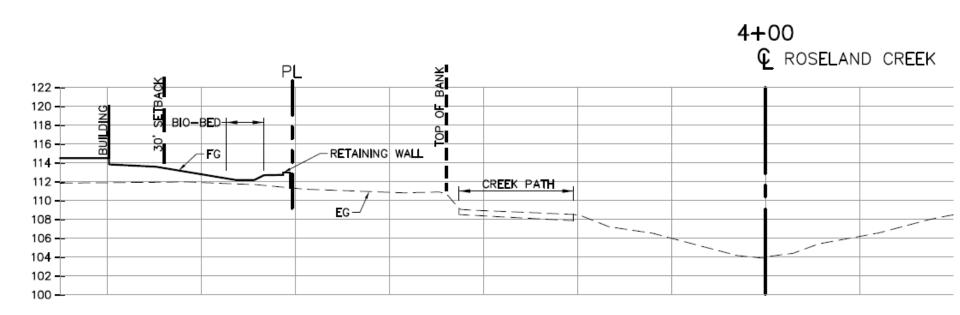


Roseland Creek - Floodplain

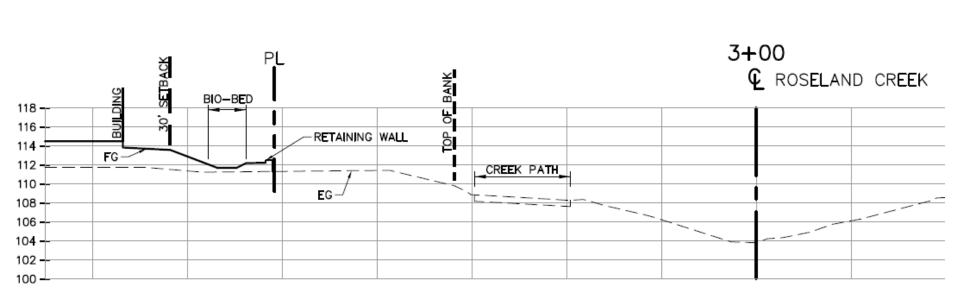


SOURCE: ESRI and Digital Globe 2021, Open Street Map 2021, FEMA 2021

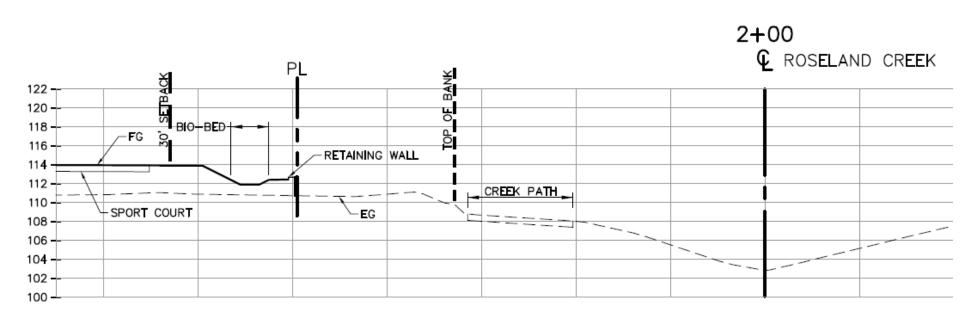




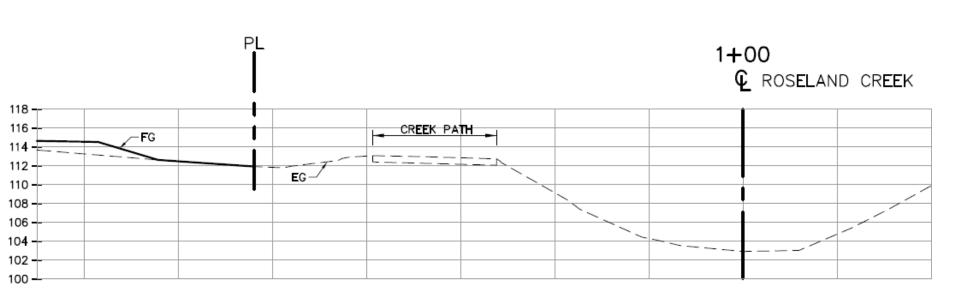
















City is the lead agency for California Environmental Quality Act (CEQA)

• Addendum to the Roseland Area/Sebastopol Road Specific Plan EIR





City Contact Information

Conor McKay, City Planner Planning and Economic Development

Ctmckay@srcity.org (emailed comments preferred)

(707) 543-4351

