

38 Degrees North Phase 3

Fall 2021 General Plan Amendment Package

General Plan Amendments

Rezoning

Major Design Review (Design Review Board)

2660 Petaluma Hill Road

November 18, 2020

Adam Ross Interim Senior Planner Planning and Economic Development





38 Degrees North Phase 3

- 30-unit multi-family residential development consisting of one 20unit building and one 10-unit building on a 1.29-acre portion of a 10.87-acre parcel known as the 38 Degrees North Phase 2 site
- Phase 3 is designed to operate with Phases 1 and 2 as a single community
- Total units on the site, if approved, is 322 units



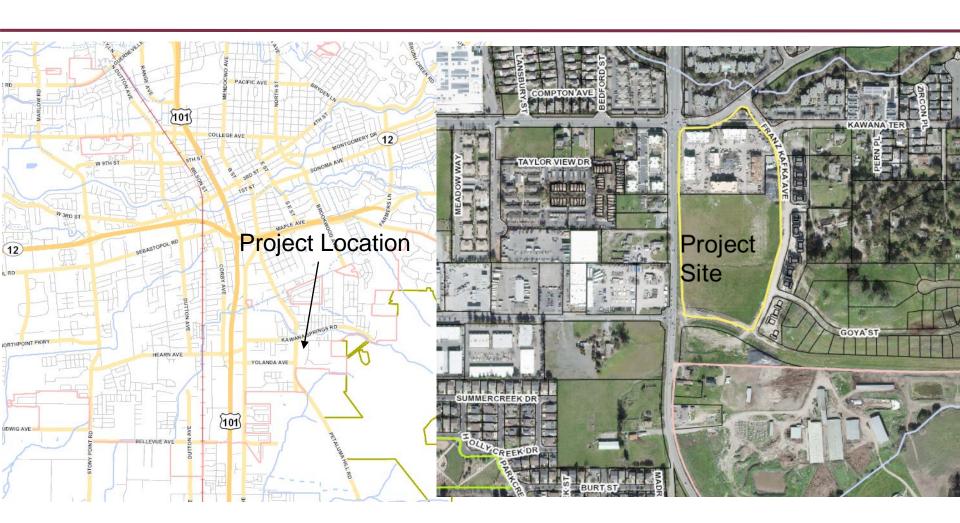


38 Degrees North Phase 3

- General Plan Diagram and Text Amendments
 - Diagram: Retail & Business Services/Medium Density Residential (8-18 units/acre) to Medium High Density Residential (18-30 units/acre) and remove "star" symbol from the site's location.
 - Text: Remove reference to Community Shopping Center on pages 2-12, 2-22, and 2-30 of the General Plan.
- Zoning Map Amendment from CSC (Community Shopping Center) and PD 96-001C to R-3-30 (Multifamily Residential)
- Major DR for new construction > 10,000 SF subject to Design Review Board

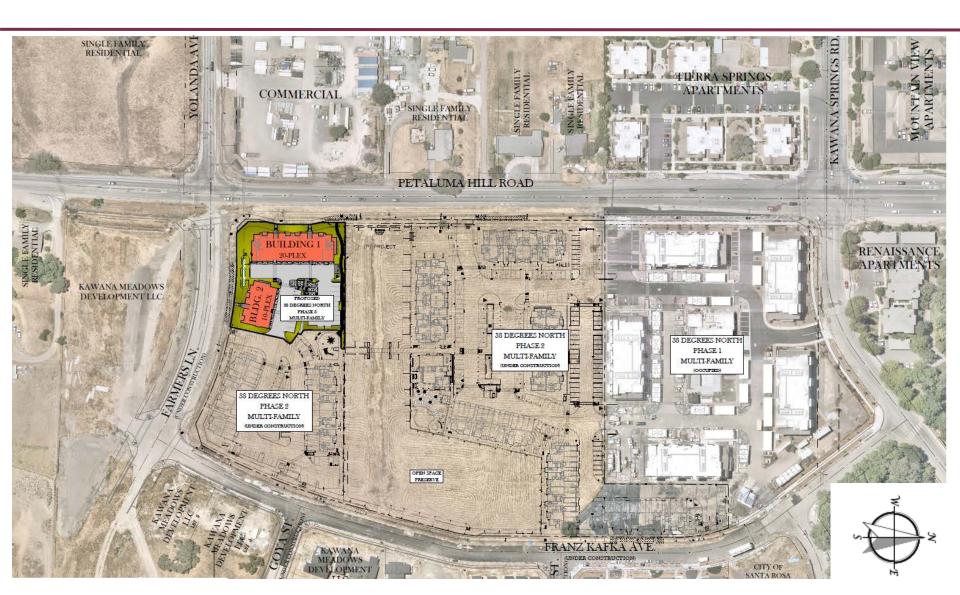


Project Site 2660 Petaluma Hill Road





Project Location 2660 Petaluma Hill Road





Project Location 2660 Petaluma Hill Road





- August 17, 2021 Design Review Board approved Phase 1:
 - 120-unit multi-family housing development with onsite amenities and state density bonus on 5.03 acre site
 - Six (6) units dedicated to very-low income residents
 - 12 units dedicated to low income residents
 - Mitigated Negative Declaration adopted for Phase
 1





- August 17, 2021 Design Review Board approved Phase 1:
 - 120-unit multi-family housing development with onsite amenities and state density bonus on 5.03 acre site
 - Six (6) units dedicated to very-low income residents
 - 12 units dedicated to low income residents
 - Mitigated Negative Declaration adopted for Phase 1
 - Fully built and occupied



- August 20, 2021 Design Review Board approved Phase 2:
 - 172-unit multi-family housing development with onsite amenities (market rate) on a 10.87-acre site
 - 2.54-acre Open Space Preserve
 - 1.29 acres preserved for 21,000 SF Community Shopping Center
 - Mitigated Negative Declaration adopted for Phase 2, included entire site
 - Entitled and in plan review for public improvement plans and grading plans

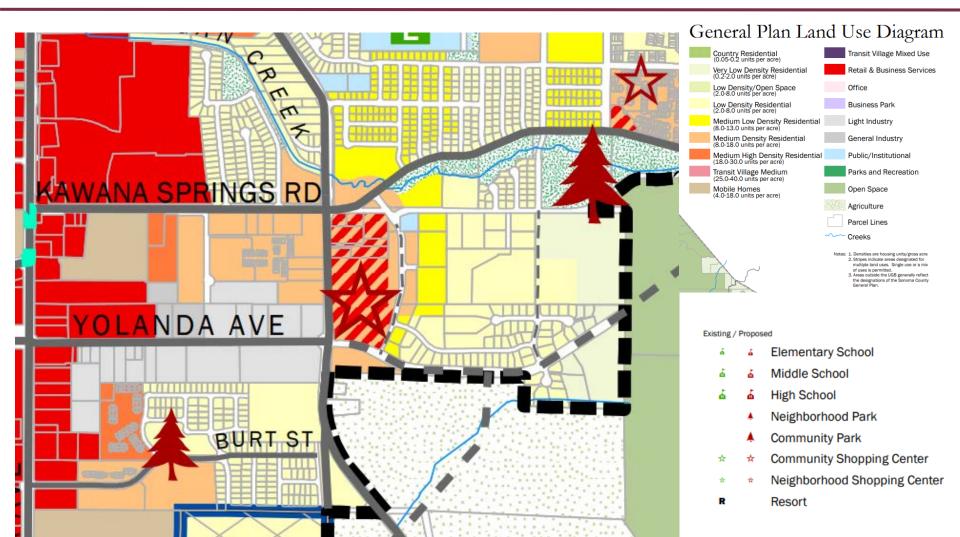


Project History

May 12, 2021	Neighborhood Meeting was held
May 13, 2021	Concept Design Review was submitted
May 19, 2021	Application was submitted to the Planning and Economic Development Department for General Plan Amendment and Rezoning
July 15, 2021	Design Review Board reviewed the Concept Item
October 13, 2021	Application for Major Design Review was submitted
October 28, 2021	SB18 Tribal Consultation meeting was held

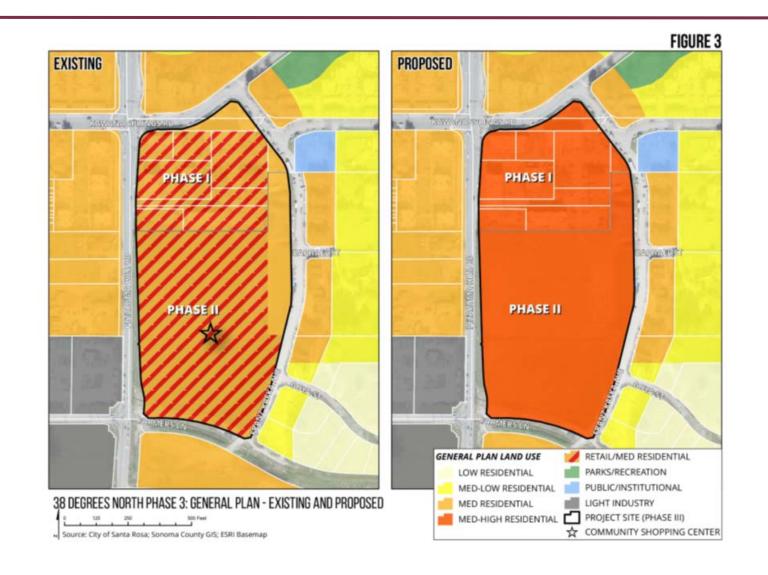


General Plan





General Plan Diagram Amendment





General Plan Text Amendment

- Remove reference to a Community
 Shopping Center at the site on page
 2-12 of the General Plan,
- Remove reference to a "Community Shopping Center" in the southeast portion of the City in Table 2-4 on page 2-20, under General Plan Policy LUL-E-1
- Remove reference to a Community Shopping Center at "Petaluma Hill Road at Yolanda Avenue" on page 2-22, Policy LUL-G-1
- Remove reference to the Community Shopping Center on page 2-30, Policies LUL-W and LUL-W-1

Table 2-4: Proposed Neighborhood Improvements

Quadrant	Parks and Recreation	Schools	Convenience Shopping
Northeast	2 Neighborhood Parks		
Northwest	5 Neighborhood Parks		Community Shopping Center
Southeast	Community Park,	Middle School	Community Shopping Center
	5 Neighborhood Parks		3 Neighborhood Shopping Centers
Southwest	Community Parks,	Middle School,	International Marketplace,
	12 Neighborhood Parks	4 Elementary Schools	Community Shopping Centers
			3 Neighborhood Shopping Centers

LUL-G-1 Develop the following areas as mixed use centers (see General Plan Land Use Diagram):

Community Shopping Centers:

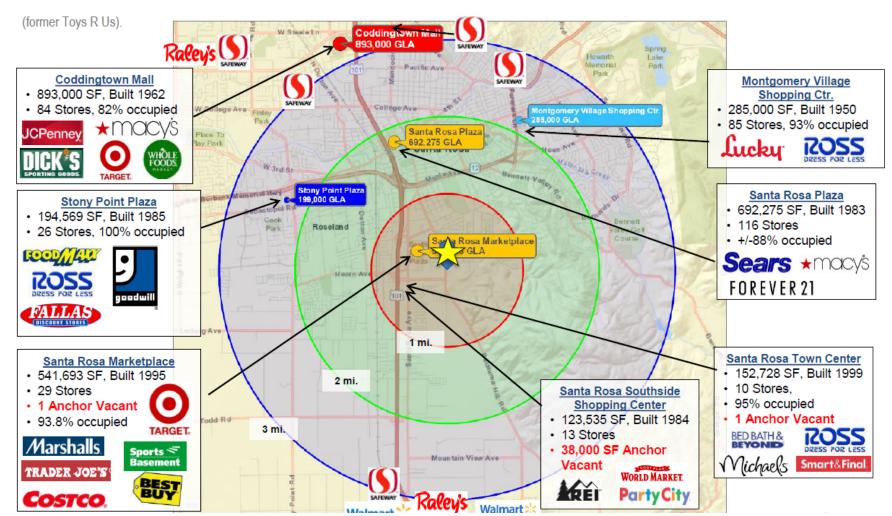
- South of Hearn Avenue, at Dutton Meadow Avenue
- West of Corporate Center Parkway, at Northpoint Parkway
- · Piner Road, at Marlow Road
- Petaluma Hill Road, at Yolanda Avenue

LUL-W Encourage pedestrian activity at the community shopping senter and neighborhood center and establish the neighborhood center as a visual focal point and center of social activity for local residents.

LUL-W-1 Provide a human scale environment at the community and neighborhood shopping centers.



General Plan Amendment







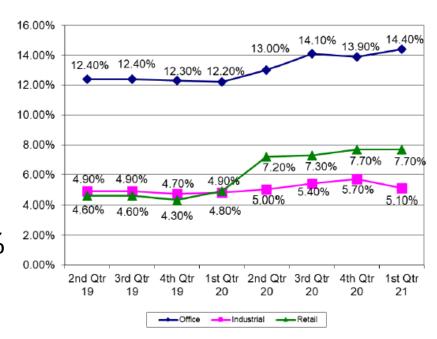
 Market Analysis by Zonda, a market research and consulting firm specializing in real estate industry, concluded that the 38 Degrees North site does not support any anchor retail uses and does not support a grocery store anchor in particular.

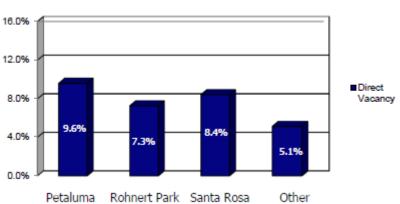


General Plan Amendment

Commercial Vacancy Rates:

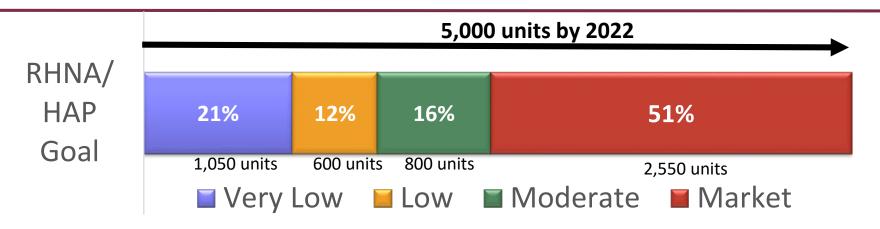
- Sonoma County 7.7% or 289,845 SF
- Santa Rosa 8.4% or 672,301
 SF
- Santa Rosa Marketplace 6.1% or 34,294 SF
 - Within 0.5 miles of the 38
 Degrees North site



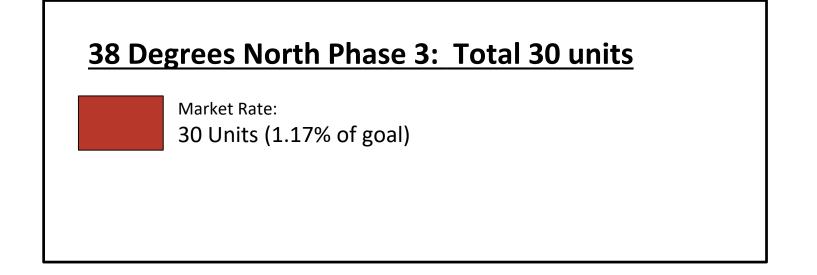




Housing Action Plan



^{*}Regional Housing Needs Allocation (RHNA) 2014 – 2022 and 2016 Santa Rosa Housing Action Plan (HAP)





General Plan Findings

LUL-A	Foster a compact rather than a scattered development pattern in order to reduce travel, energy, land, and materials consumption while promoting greenhouse gas emission reductions citywide.
LUL-E	Promote livable neighborhoods by requiring compliance with green building programs to ensure that new construction meets high standards of energy efficiency and sustainable material use.
LUL-F-1	Do not allow development at less than the minimum density prescribed by each residential land use classification.
LUL-F-2	Require development at the mid-point or higher of the density range in the Medium and Medium High Density Residential categorties. Allow exceptions where topography, parcel configuration, heritage trees, historic preservation or utility constraints made the mid-point impossible to achieve.
LUL-V	Establish a land use pattern and residential environment which promotes efficient, harmonious relationships between different activities and reinforces the identity of the southeast area.
H-A	Meet the housing needs of all Santa Rosa residents.



Zoning Map Amendment

 CSC (Community Shopping Center)

 R-3-30 (Multifamily Residential)

PD 96-001C





Proposed Elevations for Reference





Environmental Review California Environmental Quality Act (CEQA)

- CEQA Guidelines section 15164 provides that an addendum to an approved EIR is appropriate when only minor technical changes or additions are made but none of the conditions described in section 15162 has occurred;
- Addendum to 38 Degrees North Phase 2 Mitigated Negative Declaration concluded that the proposed Project would not cause new significant environmental impacts or substantial increases in the severity of significant effects beyond those previously identified as part of the City's environmental review process and none of the circumstances under CEQA Guidelines Section 15162 were triggered, therefore, no additional analysis is required.



- Several emails were received from one individual and comments from the Neighborhood Meeting
 - Concerned about removing the Community Shopping Center Designation.
 - Concerned about construction impacts to the surrounding area from fugitive dust and noise.



Recommendation

It is recommended by Planning and Economic Development Department that the Planning Commission:

- Recommend City Council adopt Addendum to MND;
- Recommend that City Council approve a General Plan Diagram and Text Amendment resolution to:
 - Change land use designations to Medium High Density Residential;
 - Remove the star symbol designating a future Community Shopping Center;
 - Remove reference to a "Community Shopping Center" in the southeast portion of the City in Table 2-4 on page 2-20, under General Plan Policy LUL-E-1;
 - Remove reference to a Community Shopping Center at "Petaluma Hill Road at Yolanda Avenue" on page 2-22, Policy LUL-G-1;
 - Remove reference to the Community Shopping Center on page 2-30, Policies LUL-W and LUL-W-1;
 and
- Recommend that the City Council adopt a Rezoning ordinance to amend the Zoning Map to R-3-30





Adam Ross
Interim Senior Planner
Planning and Economic Development
aross@srcity.org
(707) 543-4705