

BRUSH CREEK MINOR SUBDIVISION

2210 BRUSH CREEK RD

November 18, 2021

Kristinae Toomians Senior Planner Planning and Economic Development

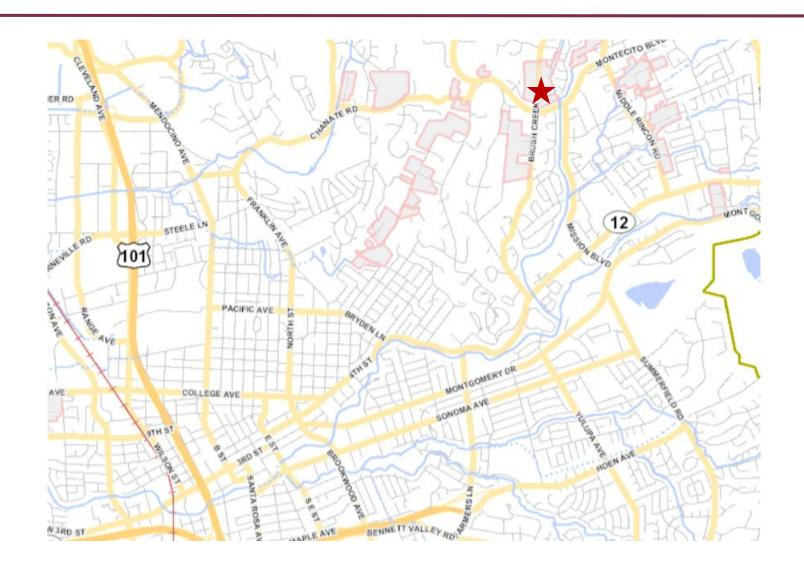


Project entitlements include:

- General Plan Amendment from Very Low Residential to Low Residential
- Prezoning/Annexation to R-1-6 (Single-Family Residential)
- Tentative Map dividing the parcel into 4 lots and a remainder (The Tentative Parcel Map will go before the Subdivision Committee for review at a future date.)







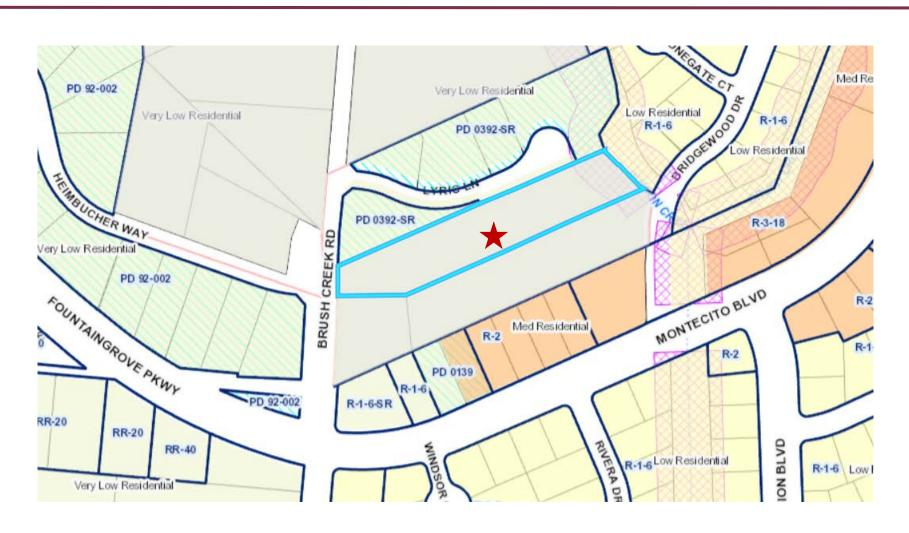


Project Location 2210 Brush Creek Rd





General Plan & Zoning





General Plan & Zoning

Existing

Very Low Density (0.2-2 du/ac)
County Zoning - RR

Proposed

Low Density (2-8 du/ac)

R-1-6 – Single-Family

Residential





RR – Rural Residential is the implementing zoning district for Very Low Density Residential.

- Allows for a minimum parcel size of 20,000square-feet
- Restricts development to one dwelling unit and an accessory dwelling unit per lot
- General Plan Designation restricts the maximum density to 2 dwelling units per acre



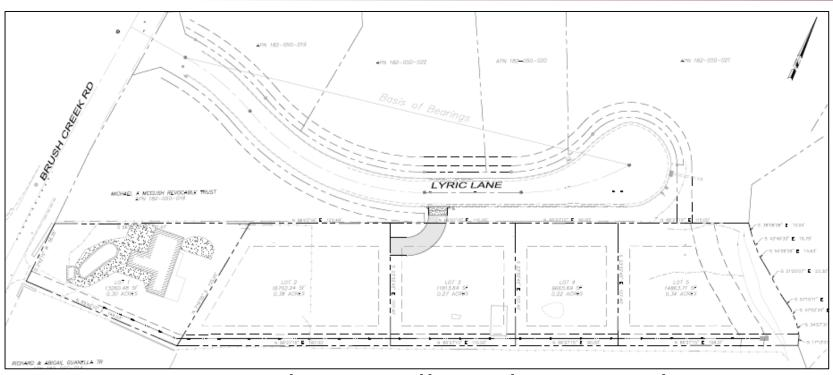


Low Density Residential density of 2.0 to 8.0 dwelling units per gross acre.

The applicant requests the R-1-6 implementing zoning designation, which permits 6,000-square-foot minimum lots.



General Plan & Zoning



- Tentative Parcel Map will result in parcel sizes that would range in size from 9,665 to 16,702 square feet.
- The resulting density is 3 dwelling units per acre.

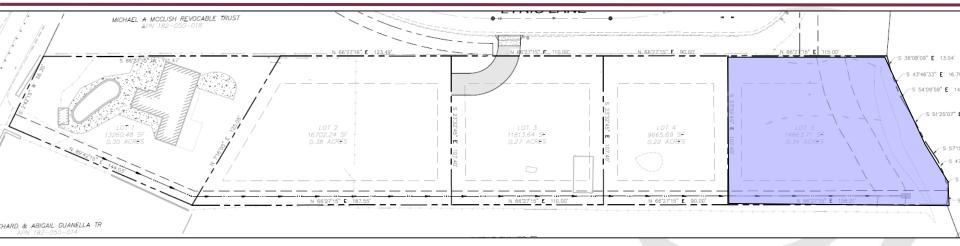


Rincon Creek Reach 1





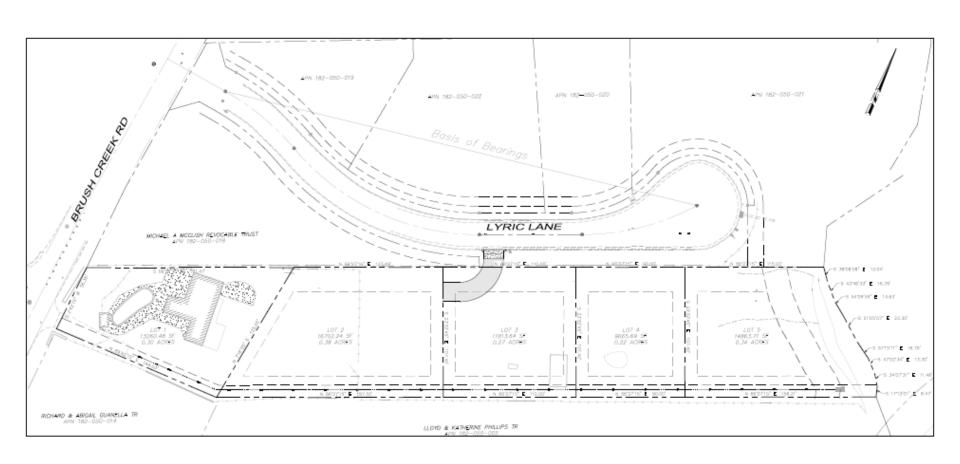
Santa Rosa Citywide Creek Master Plan



- The project site is adjacent to Rincon Creek Reach 1 in the Citywide Creek
 Master Plan.
- Rincon Creek Reach 1 is designated as a natural creek.
- Proposed Lot 5 (rear) is directly adjacent to the creek along the rear property line and is more than 30-feet from the creek setback.
- On May 27, 202, the WAC concluded that the proposed setbacks for the proposed lot adjacent to the creek is consistent with the Citywide Creek Master Plan.



Tentative Map





Public Comments

- One comment was received in response to the Notice of Intent to Adopt a Mitigated Negative Declaration for the project.
 - The respondent voiced concerns regarding traffic impacts to Brush Creek and the Fountaingrove/Brush Creek intersection, as a result of poor visibility.
 - The City Traffic Division concluded that the proposed subdivision does not generate an amount of traffic that would be a concern in terms of Level of Service (LOS). Additionally, it is below the 110 vehicle trips per day that would trigger a VMT analysis.
 - Necessary public and onsite improvements will be determined at the time of the Tentative Parcel Map.
- No additional public comments have been received at the time that this Staff Report was prepared.



Environmental Review California Environmental Quality Act (CEQA)

- An Initial Study was prepared in compliance with the California Environmental Quality Act (CEQA).
- The proposed project would result in potentially significant impacts in:
 - Air Quality
 - Biological Resources
 - Cultural Resources
 - Geology & Soils
- The project impacts would be mitigated to a less-thansignificant level through implementation of recommended mitigation measures contained in the MMRP.





Kristinae Toomians
Senior Planner
Planning and Economic Development
KToomians@srcity.org
(707) 543-4692