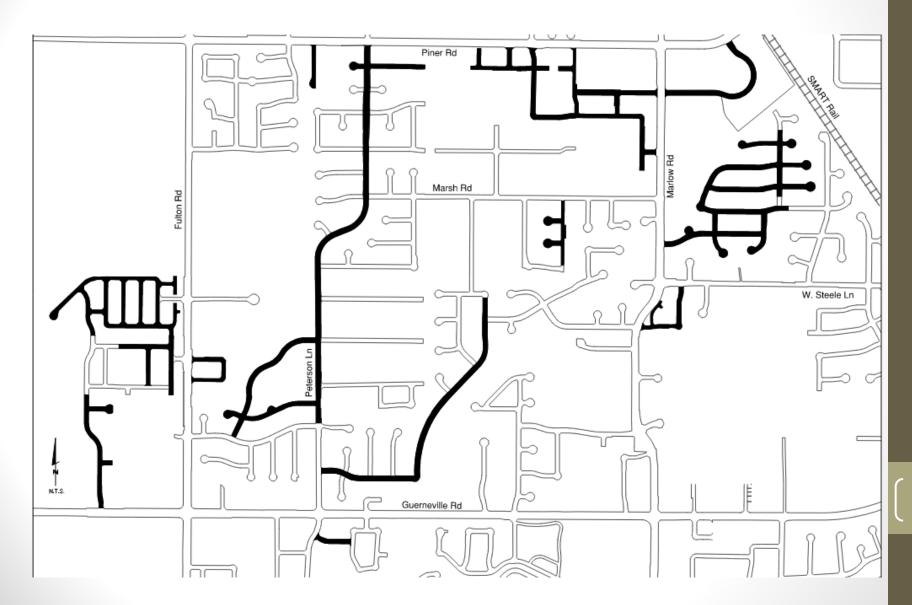
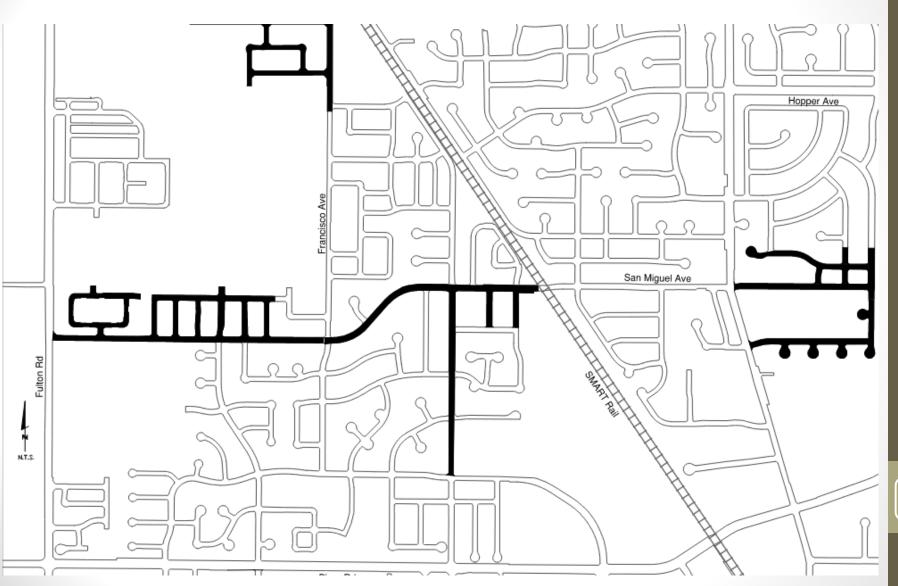


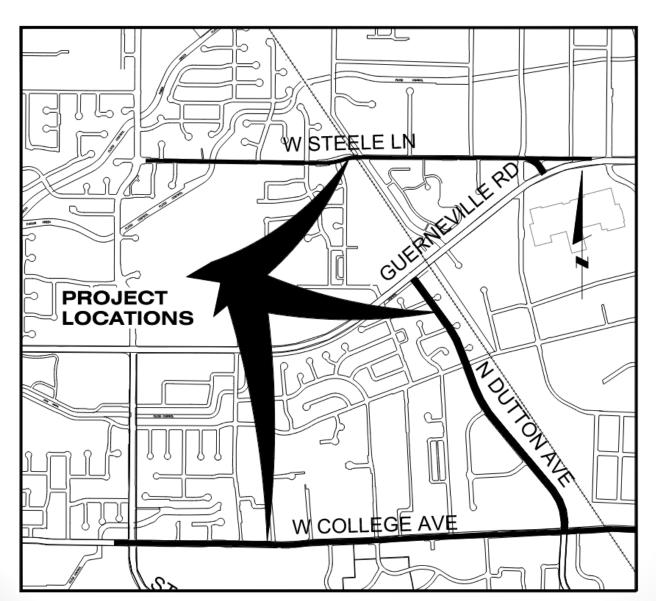
CAPITAL IMPROVEMENT PROGRAM UPDATE

City Council
June 17, 2025

Dan Hennessey, Director Transportation and Public Works 1

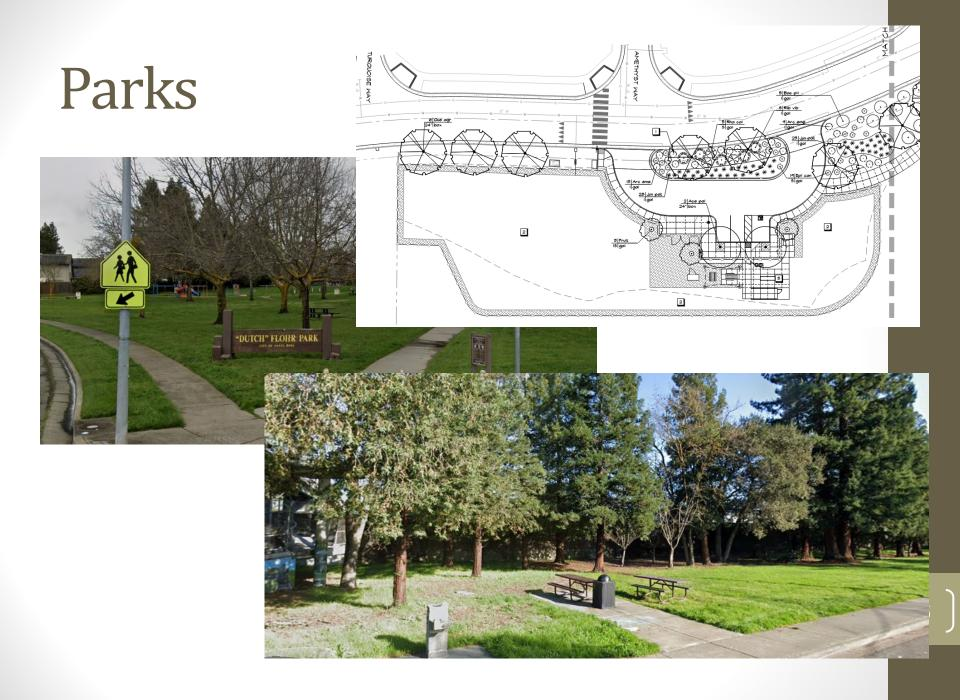


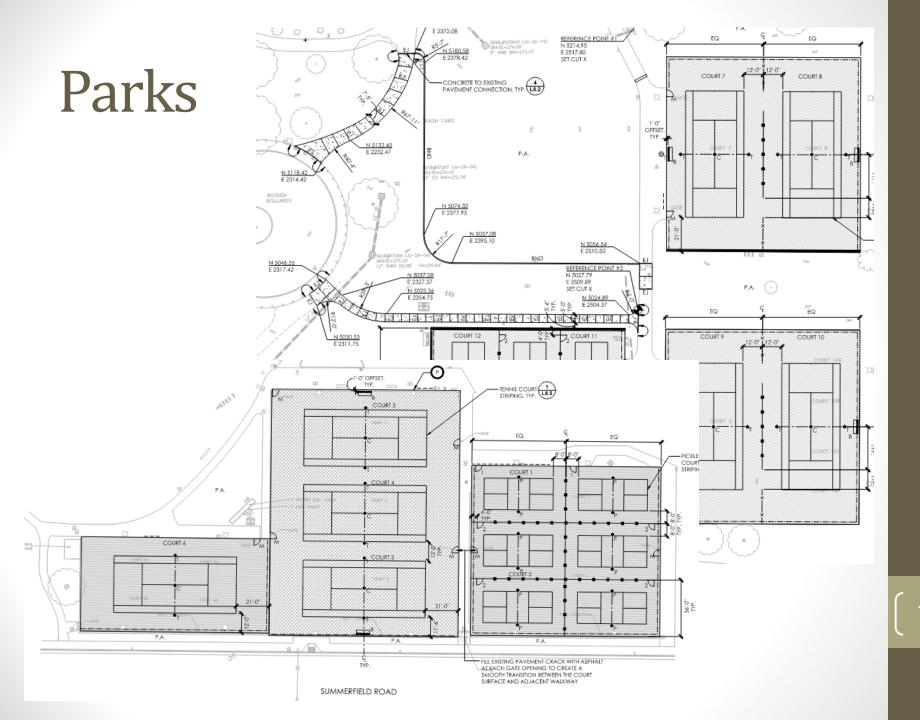












Water STONY POINT HEARN AVE. SHEET 3 - HORIZONTAL CO DUTTON MEADOW SHEET 24 - EC PLAN-STA 2 CORBY AVE. ROSA MULTI-USE PATH AVE. 101 SHEET 10 - PLAN & Proc. SHEET 25 - EC PLAN-STA 232+10-239+9-SHEET 5 - HORIZONTAL CONTROL PLAN-STA 240+00-248+50 SHEET 8 - SITE PROTECTION & DEMO PLAN-STA 240+00-248+50 SHEET 11 - PLAN & PROFILE-STA 240+00-248+50 SHEET 26 - EC PLAN-STA 240+00-248+50 (E) MAINTENANCE ROAD APN: 043-135-027

Go Sonoma

- Stony Point Corridor Improvements
- Roundabout feasibility analysis, design and construction
- Rapid Rectangular Flashing Beacons and ramps at 40 locations.
- Corridor Plans for Santa Rosa Ave and Petaluma Hill Rd
- HAWK installations at 5 locations
- Shared Use Path/ Fire Break from Bennett Valley Rd to Kawana Springs (FLX)
- Steele Lane, Pacific Ave, North St/Franklin Ave Pavement Preventative Maintenance and Bicycle Enhancements
- Highway 12/Fulton near term improvements
- Cleveland Paving (Hopper to Guerneville)
- BPOC area enhancements