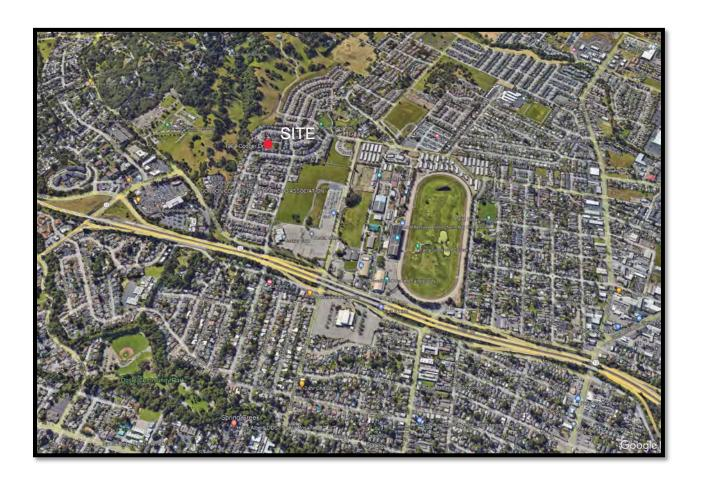


3.20.23

VISUAL ANALYSIS

1964 Cooper Dr Santa Rosa



SITE LOCATION






SITE LOCATION

VIEWED FROM NORTH
ABOVE BURBANK NEIGHBORHOOD



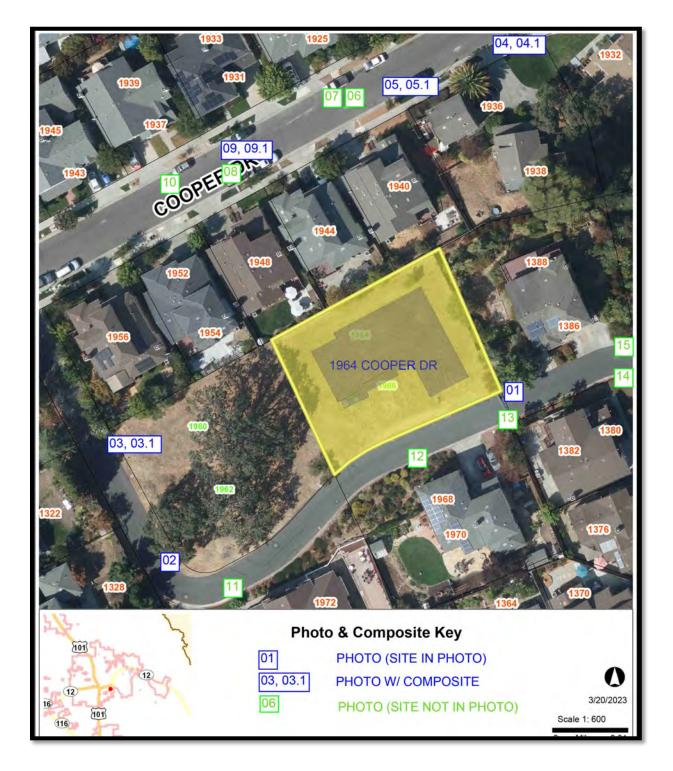


SITE LOCATION


VIEWED FROM NORTH

ABOVE HIGHWAY 12









PROPOSED RESIDENCE

SOUTH ELEVATION

VIEWED FROM COOPER DR, ACCESS DRIVE





PROJECT SITE: 1964 COOPER DR

O1 VIEWED FROM SOUTHEAST, ACCESS DRIVE





PROJECT SITE: 1964 COOPER DR

O2 VIEWED FROM SOUTHWEST, ACCESS DRIVE (ACROSS VACANT PARCEL 1960 COOPER DR)






PROJECT SITE: 1964 COOPER DR

O3.0 VIEWED FROM WEST, ACCESS DRIVE (ACROSS VACANT PARCEL 1960 COOPER DR)





COMPOSITE: PROJECT SITE 1964 COOPER DR

O3.1 VIEWED FROM SOUTHWEST, ACCESS DRIVE
(ACROSS VACANT PARCEL 1960 COOPER DR)





1938 COOPER DR

04.0 VIEWED FROM NORTHEAST





COMPOSITE: 1938 COOPER DR

04.1 VIEWED FROM NORTHEAST





1936-40 COOPER DR

05.0 VIEWED FROM NORTH





COMPOSITE: 1936-40 COOPER DR

05.1 VIEWED FROM NORTH






1940 COOPER DR

06.0 VIEWED FROM NORTH





1940-52 COOPER DR

07.0 VIEWED FROM NORTHEAST





1948-52 COOPER DR

08.0 VIEWED FROM NORTHEAST





1948-52 COOPER DR

09.0 VIEWED FROM NORTH





COMPOSITE: 1948-52 COOPER DR

09.1 VIEWED FROM NORTH






1936-48 COOPER DR





1972 COOPER DR





1968 COOPER DR





1380 GORDON LN





1380 GORDON LN





1386 GORDON LN

15 VIEWED FROM SOUTH