













DRAFT GENERAL PLAN

Community Advisory Board, August 23, 2023



Communities are planned by thinking about where homes, buildings, stores, parks, schools, roads, and other features should be located and how they relate to each other.



But planning also involves thinking about what people need and how they can stay safe, have access to education and jobs, and have a voice in decisions that affect their lives.













SANTA ROSA GENERAL PLAN UPDATE www.SantaRosaForward.com

The General Plan Update process, known as **Santa Rosa Forward**, provides an important opportunity to **revisit** and **rethink** community planning policies and programs.

The goal is to think about how we want to improve Santa Rosa now and into the future!



ANTA ROSA GENERAL PLAN UPDATE www.SantaRosaForward.com

What is a General Plan?

California state law requires each jurisdiction to adopt a General Plan "for the physical development of the city." General Plans address a range of important community elements, 9 of them are mandatory: land use, circulation, noise, safety, housing, open space, conservation, air quality, and environmental justice.

General Plan
Elements
required by the
State of
California



General Plan Process

We are currently in the *Draft General Plan* phase of the project.

Project Timeline



NTA ROSA GENERAL PLAN UPDATE www.SantaRosaForward.com 6

Milestone Reports

Community Involvement Strategy

August 2020

Existing Conditions Report

December 2020

Briefing Book


February 2021

Vision Statement

August 2021

Alternatives Workbook

January 2022 Final Preferred
Alternative
October
2022



SANTA ROSA GENERAL PLAN UPDATE www.SantaRosaForward.com

2050 General Plan Vision Statement

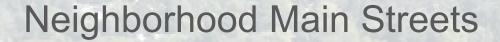
Refined by the community in Summer 2021

Santa Rosa is a diverse, equitable, and sustainable community built on civic engagement that empowers everyone to provide and support equal and affordable opportunities to obtain good housing, education and jobs; to enjoy vibrant cultural events and arts; and to live healthy lives in resilient neighborhoods that adapt to social and environmental change.

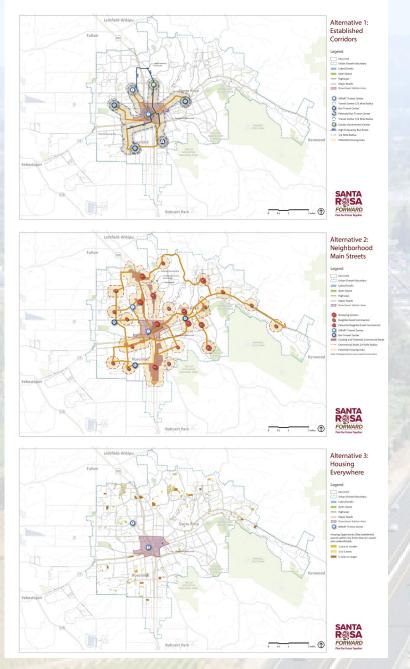


ANTA ROSA GENERAL PLAN UPDATE www.SantaRosaForward.com

Alternatives Established Corridors



Housing Everywhere



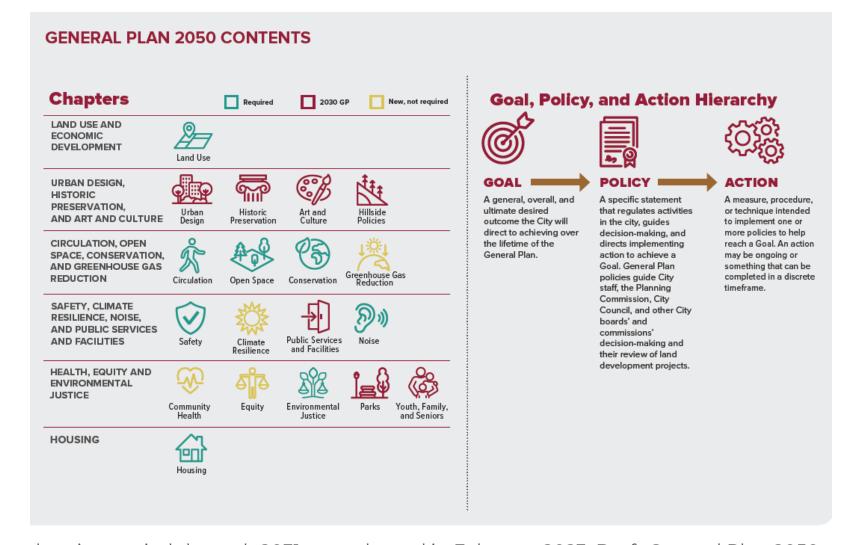
SANTA ROSA GENERAL PLAN LIPDATE www.SantaRosaEorward.com



Santa Rosa General Plan 2050

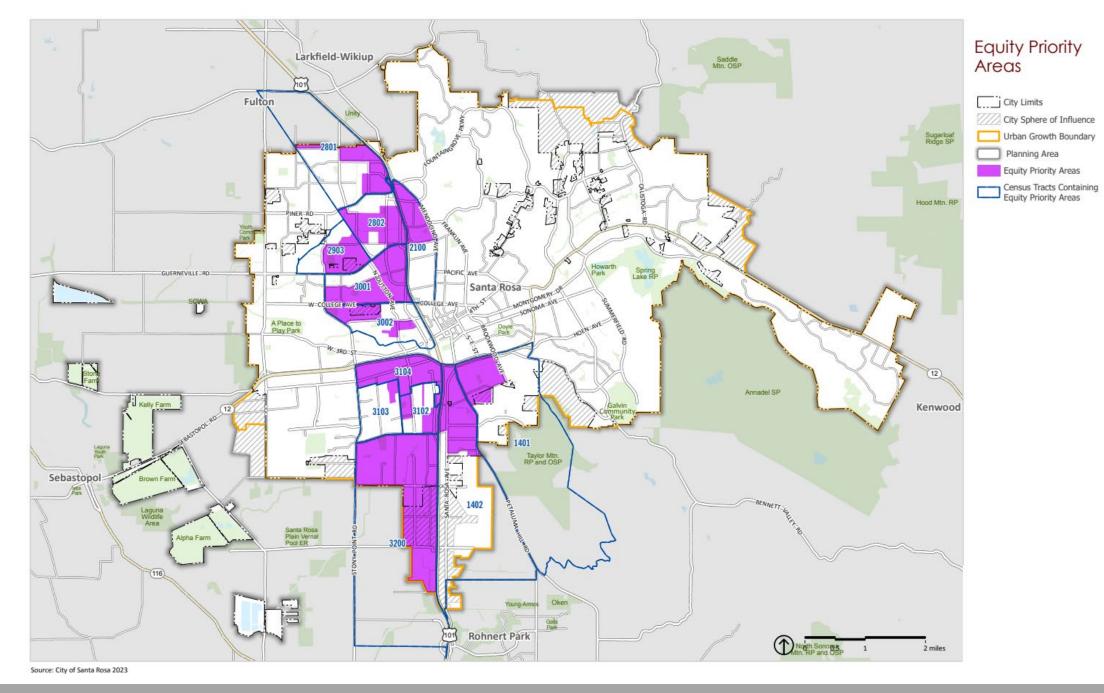
General Plan Contents

Draft Santa Rosa General Plan 2050 consolidates the State mandated General Plan elements into five chapters* that address both required and optional General Plan topics. Each chapter includes goals, policies, and actions that work together to achieve the community's vision for the future.

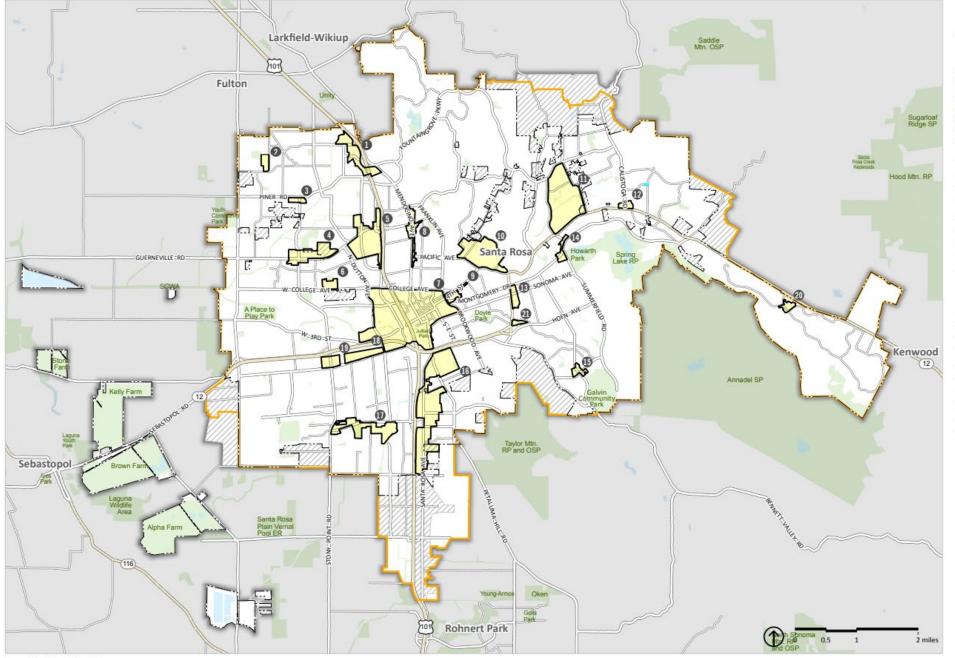


*The City's Housing Element covering the planning period through 2031 was adopted in February 2023. Draft General Plan 2050 does not propose any changes to the Housing Element.

SANTA ROSA GENERAL PLAN UPDATE www.SantaRosaForward.c



SANTA ROSA GENERAL PLAN UPDATE www.SantaRosaForward.



Areas of Change

City Limits City Sphere of Influence Urban Growth Boundary Planning Area Areas of Change Fountain Grove/Mendocino Interchange Prancisco Avenue Rosewood Village Marlow Center and Lance Drive Annexation Coddingtown Mest College Neighborhood Center Downtown Station Area Mendocino Corridor 4th Street Corridor Flamingo Center Montecito . B St. Francis Shopping Center Montgomery Village 4 Howarth Commercial Bennett Valley Santa Rosa Marketplace/South Park 19 Hearn Corridor Roseland 19 Stony Point Circle @ Oakmont 20 Southeast Greenway

Source: City of Santa Rosa 2023

SANTA ROSA GENERAL PLAN UPDATE www.SantaRosaForward.cor

LAND USE AND ECONOMIC DEVELOPMENT



OVERVIEW

How land is used in Santa Rosa can make a big difference in how people feel about and interact in local neighborhoods and in how the local economy operates. General Plan 2050 seeks to reinforce local pride, increase local investment, and bolster the vitality of the city as a whole.

Land Use and Economic Development in the Plan: The Land Use and Economic Development chapter of the General Plan supports thoughtful land use planning and economic development strategies to enhance and build on neighborhood assets, address current challenges, increase economic and environmental vitality, increase personal opportunity, and improve quality of life for everyone in Santa Rosa.

Land Use Classifications: The citywide land use classifications represent adopted City policy intended to achieve the community's vision. They are meant to be broad enough to give the city flexibility in implementation, and clear enough to provide sufficient direction to carry out the General Plan.

► CHAPTER GOALS

Goal 2-1: Ensure that growth and change serve community needs, protect the environment, improve fiscal stability, and enhance quality of life for all members of the community.

Goal 2-2: Promote city-centered growth and investment with a neighborhood-focused approach to create complete and connected communities that provide for community members' daily needs within easy walking or biking distance.

Goal 2-3: Promote livability by creating a variety of housing types near transit to reduce greenhouse gas emissions.

Goal 2-4: Ensure that new growth and development are resilient to economic cycles and forces.

Goal 2-5: Foster sustained, inclusive growth that generates long-term, shared value in the community and creates economic opportunities for all residents.

Goal 2-6: Maintain vibrant, convenient, and attractive commercial centers.

presented in this chapter:

- » Require construction measures that make exposure to air pollution less severe for and 12 (Action 2-1.3).
- » Support micro-entrepreneurialism. neighborhood-centered businesses and job creation, home-based businesses, mobile food and craft vendors, and community gathering events in all nonresidential zoning districts (Actions 2-4.6, 2-5.8, and 2-5.9).

▶ VISUALIZING THE CONCEPT









Retail Activities







Figure 2-6



Medium Low Density Rev Medium High Density Re

General Plan

Retail and Business Sendo Retail/Medium Res Mixed Us Office/High Bay Mond Use

Transit Village Mond Use

Taret Vilage Medium Station Mond Use Core Mixed Line

Neighborhood Mixed Use Maker Mond Use

Light Industry General Industry Public/Inettlutional

Parks and Recreation Open Space Agriculture

▶ NEW IDEAS

The following are some of the new ideas

- development within 500 ft of Highways 101

3

CIRCULATION, OPEN SPACE, CONSERVATION, AND GREENHOUSE GAS REDUCTION



OVERVIEW

Responsible management of the built and natural environments now and in the future is essential to ensure the well-being of current and future generations.

Circulation: The General Plan works to further expand the city's transportation options and support the mobility needs of everyone in Santa Rosa, prioritizing modes like transit and bike that minimize greenhouse gas emissions.

Open Space and Conservation: Open space in and around Santa Rosa offers multiple community benefits, including visual enjoyment, watershed protection, recreation use, and hazard risk reduction. General Plan 2050 guides City efforts to conserve (preserve and protect) resources, including the city's open space areas and air quality.

Greenhouse Gas Reduction: This chapter provides goals, policies, and actions to reduce greenhouse gas (GHG) emissions in the transportation and energy sectors, which generate the highest shares of GHG emissions. Additional GHG reducing strategies are present in other chapters of the General Plan where topics such as land use and public services and facilities are addressed. The City's GHG Reduction Strategy, currently under development, will present all City GHG reduction measures in a comprehensive plan.

▶ VISUALIZING THE CONCEPT















Conservation

CHAPTER GOALS

Goal 3-1: Provide an integrated land use and transportation system with safe and efficient movement of people and goods for all modes of travel that prioritizes reduction of transportation-related GHG emissions.

Goal 3-2: Provide a safe and accessible active and public transportation network that reduces dependence on single occupancy vehicles, prioritizing Equity Priority Areas and Areas of Change.

Goal 3-3: Ensure that traffic-related impacts of proposed land uses are evaluated and mitigated.

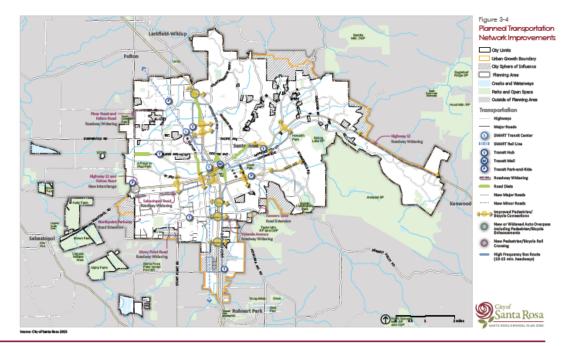
Goal 3-4: Protect, expand, maintain, and restore natural resources, open space, and agricultural land.

Goal 3-5: Achieve net carbon neutrality by 2030.

▶ NEW IDEAS

The following are some of the new ideas presented in this chapter:

- » Prioritize transportation investments that support walking, biking, transit, carpools, and rideshares, especially in Equity Priority Areas (Actions 3-1.7 and 3-1.14), or areas that have been underinvested.
- » Continue to reduce parking requirements (Action 3-1.9).
- » Prohibit new drive-throughs (retail and services) and provide incentives to discontinue existing ones (Action 3-4.34).



URBAN DESIGN, HISTORIC PRESERVATION, AND ARTS AND CULTURE





OVERVIEW

Attractive design of buildings and outdoor spaces, cultural and historic preservation, and art in public spaces support a high quality of life and esteem for Santa Rosa residents and businesses.

Urban Design: The City's urban design standards encourage development to highlight the natural and historical features of established areas, create distinct architectural identities in emerging areas, and protect views of the natural, unbuilt areas surrounding Santa Rosa.

Historic Resources: Santa Rosa's historic resources include sites, structures, districts, and landmarks, marked by a rich architectural heritage, spanning many periods.

Cultural Resources: Native American habitation in the Santa Rosa region began about 7,000 years ago. The city contains almost 200 recorded Native American resources and there is a high potential for finding more Native American sites in Santa Rosa.

Arts: Arts have the power to connect people, promote cultural inclusion and diversity, create civic pride and a sense of community, stimulate the local economy, and inspire the creative spirit.

VISUALIZING THE CONCEPT















▶ CHAPTER GOALS

Goal 4-1: Preserve and enhance Santa Rosa's community character through attractive urban and environmental design and intentional development.

Goal 4-2: Protect the historic and cultural resources of Santa Rosa and enrich the sense of place and understanding of the city's history and prehistory.

Goal 4-3: Support an empowered, thriving, and inclusive Santa Rosa community connected through the power of art.

NEW IDEAS

The following are some of the new ideas presented in this chapter:

- » Provide planting strips with large canopy trees between the road and sidewalk along commercial streets to support safety and placemaking (Action 4-1.5).
- » Remove obstacles for owners of historic properties to support preservation (Action 4-2.11).



5

SAFETY, CLIMATE RESILIENCE, NOISE, AND PUBLIC SERVICES AND FACILITIES



OVERVIEW

The beautiful environment that attracts people to Santa Rosa also creates potential risks from hazards that can harm people and property and cause economic and social dislocation.

Geologic and Seismicity: The relatively flat valley floor adjacent to highland areas in and around Santa Rosa signifies the presence of active earthquake faults.

Flooding and Dam Failure: Santa Rosa is in the Russian River watershed and has experienced flooding in the past. Rain events can overwhelm local drainages, especially the low-lying areas in the southwest part of the city, where critical sewer treatment facilities are located.

Emergency Preparedness: The City has taken proactive measures to prepare the community for an emergency event and is poised to respond quickly and efficiently in a disaster event.

Public Services and Facilities: The General Plan supports the City's ability to provide superior public services and facilities for the community, including ensuring sufficient water supply, facilitating cooperation with local and regional emergency responders, and expanding efforts to focus policing on community-based solutions.

Climate Resilience: While General Plan 2050 works to reduce GHG emissions and reverse the effects of climate change, effective hazard mitigation must simultaneously support the community's ability to adapt to and recover from changing climate conditions.

Wildland and Urban Fires: Santa Rosa and Sonoma County are prone to wildfire that can be intense and uncontrollable—the area is especially susceptible in the wildland urban interface. The General Plan and other plans and City activities reduce the threat of fires and protect the community.

► CHAPTER GOALS

Goal 5-1: Minimize community exposure to seismic and geologic hazards.

Goal 5-2: Effectively manage the potential effects of flooding and dam failure.

Goal 5-3: Increase community resilience to future wildfire threats.

Goal 5-4: Protect all community members and businesses from hazardous materials exposures and releases.

Goal 5-5: Santa Rosa is prepared for future emergencies.

Goal 5-6: Santa Rosa is a resilient city able to adapt to, recover from, and thrive under changing climate conditions.

Goal 5-7: Protect the community from adverse noise impacts that can decrease quality of life.

Goal 5-8: Provide adequate and high-quality city services for water, wastewater, recycled water, stormwater, and solid waste.

Goal 5-9: Help provide superior and lifelong educational opportunities for all community members.

Goal 5-10: Provide efficient and effective police and fire services for all members of the community.

NEW IDEAS

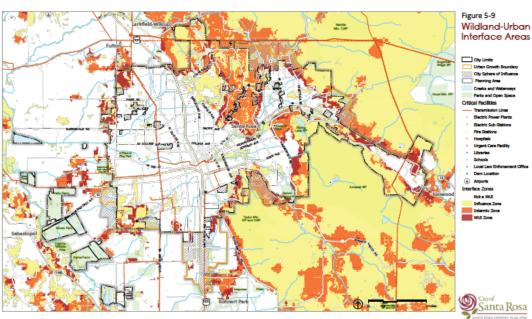
The following are some of the new ideas presented in this chapter:

- » Create opportunities to proactively relocate existing development from high fire risk areas (Action 5-3.11).
- » Explore options to prohibit increased density of residential and non-residential uses in fireprone areas (Action 5-3.12).

▶ VISUALIZING THE CONCEPT







Source: PRAF, 2015; CalDES, 2021.

HEALTH, EQUITY, AND ENVIRONMENTAL JUSTICE



OVERVIEW

Like many communities, Santa Rosa faces long-standing inequities and health disparities between certain areas and groups in the city. The General Plan identifies these issues and presents meaningful solutions.

Health for All Residents: Santa Rosa is committed to maintaining and enhancing the health and quality of life for the community by integrating "Health in All Policies," a practice that incorporates community and individual wellbeing into decision-making across all City government sectors and policy areas.

Food Access and Urban Agriculture: Access to fresh foods, whole grains, and other unprocessed or minimally processed foods is essential to good health. The General Plan identifies Healthy Food Priority Areas, where residents may lack access to fresh foods, to target efforts to meet the nutritional needs of these communities.

Violence Prevention and Equitable Policing: General Plan 2050 includes strategies to enhance safety and make residents of all ages, races, and ethnicities across Santa Rosa feel safe and welcome in the community.

Parks: Santa Rosa features a wonderful network of parks offering a variety of recreation opportunities. The City, however, continues to work toward an ambitious target of offering 6 acres of parkland for every 1,000 residents, while maintaining and enhancing the quality of existing parkland.

Youth, Family, and Seniors: The City aims to enhance opportunities for young people, families, and seniors to enjoy a high quality of life with age-appropriate services and the ability to age in place.

VISUALIZING THE CONCEPT









Language Accessible









CHAPTER GOALS

Goal 6.1: Improve health and well-being for all community members by emphasizing community health in all City policies, programs, actions, and activities.

Goal 6.2: Advance health equity by understanding and addressing key social determinants of health.

Goal 6.3: Promote meaningful community engagement and empower residents through inclusive communication, outreach, and capacitybuilding to participate in City planning and decision making.

Goal 6.4: Maintain and enhance a culture of language access and justice in City communications and public participation in planning and decisionmaking processes.

Goal 6.5: Minimize risk of displacement and gentrification while ensuring housing is safe and sanitary for all residents.

Goal 6.6: Ensure that all households and individuals have convenient, daily access to affordable healthy food, including fresh produce.

Goal 6.7: Ensure community safety and foster neighborhood environments that are welcoming to all ages, cultures, races, and ethnicities.

Goal 6.8: Make parks the center for improving personal and community well-being.

Goal 6.9: Foster environments that support families and community members of all ages with highquality, equitably accessible amenities, programs, and services.

NEW IDEAS

The following are some of the new ideas presented in this chapter:

- » Ensure that every decision made by the City of Santa Rosa promotes community health. sustainability, equity, and environmental justice (Actions 6-1.3, 6-1.4, 6-1.11, and 6-1.12).
- » Restrict tobacco and alcohol sales where there is already a high concentration of retailers and near sensitive populations, such as near schools and senior facilities (Action 6-2.14).
- » Require convenience stores, supermarkets. liquor stores, and neighborhood markets to carry fresh produce (Action 6-6.2).
- » Require extra review for new chain restaurants and at least 300 feet between fast-food chains (Actions 6-6.7 and 6-6.8).
- » Allow all forms of urban agriculture (including) rooftop, indoor, and other gardens) by right citywide and allow on-site produce exchanges and sales (Action 6-6.13).



Next Steps

- Thank you for your ideas and feedback!
- The Project Team will summarize all community comments and feedback gathered during these discussions. This input will help refine the General Plan.
- Make sure you stay involved in the process! Please visit the project website to follow project updates and learn about upcoming opportunities to get involved. Your ideas, feedback, and perspective is important.

SANTA ROSA GENERAL PLAN UPDATE www.SantaRosaForward.c

Draft General Plan Survey

Go to the web link or scan the QR code to the right to open the online survey.

santarosaforward.com/GPSurvey

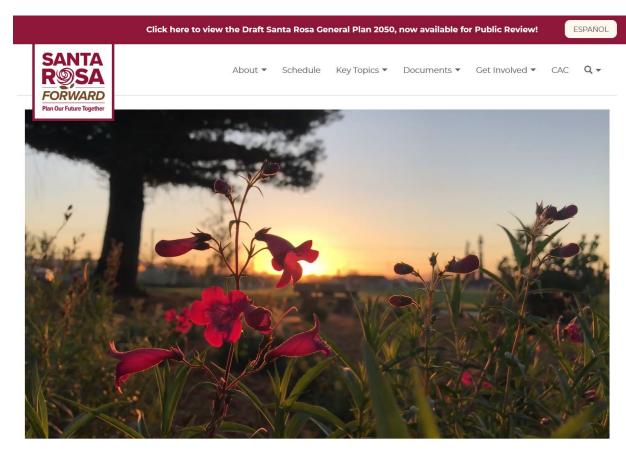


SANTA ROSA GENERAL PLAN UPDATE www.SantaRosaForward.

Project Website

Please visit the project website. It contains a wealth of project information, documents, and materials.

www.SantaRosaForward.com



SANTA ROSA GENERAL PLAN UPDATE