









DRAFT GENERAL PLAN 2050

Planning and Economic Development

Board of Community Services meeting of August 23, 2023



Communities are planned by thinking about where homes, buildings, stores, parks, schools, roads, and other features should be located and how they relate to each other.



But planning also involves thinking about what people need and how they can stay safe, have access to education and jobs, and have a voice in decisions that affect their lives.



The General Plan Update process, known as **Santa Rosa Forward**, provides an important opportunity to **revisit** and **rethink** community planning policies and programs.

The goal is to think about how we want to improve Santa Rosa now and into the future!

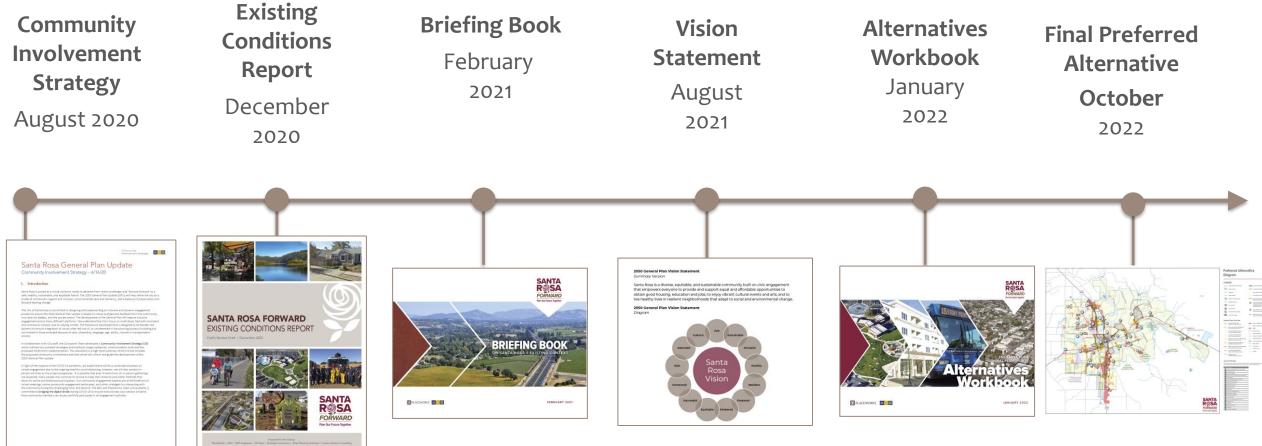


General Plan Process

We are currently in the *Draft General Plan* phase of the project.



Milestone Reports



Ory of Santa Rosa | General Plan Update

2050 General Plan Vision Statement

Refined by the community in Summer 2021

Santa Rosa is a diverse, equitable, and sustainable community built on civic engagement that empowers everyone to provide and support equal and affordable opportunities to obtain good housing, education and jobs; to enjoy vibrant cultural events and arts; and to live healthy lives in resilient neighborhoods that adapt to social and environmental change.



Questions about the project?

DRAFT GENERAL PLAN SUMMARY

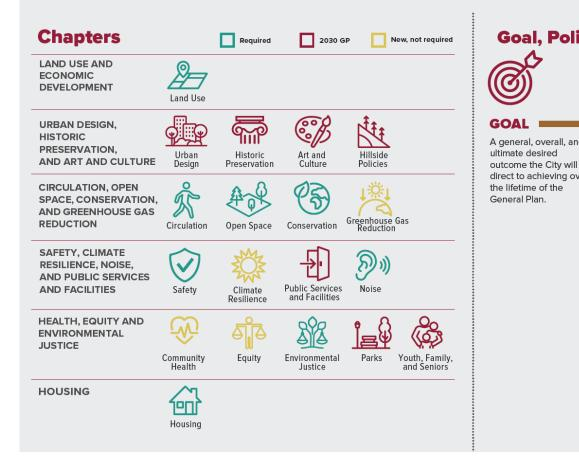


Santa Rosa General Plan 2050

General Plan Contents

Draft Santa Rosa General Plan 2050 consolidates the State mandated General Plan elements into five chapters* that address both required and optional General Plan topics. Each chapter includes goals, policies, and actions that work together to achieve the community's vision for the future.

GENERAL PLAN 2050 CONTENTS







GOAL

ACTION

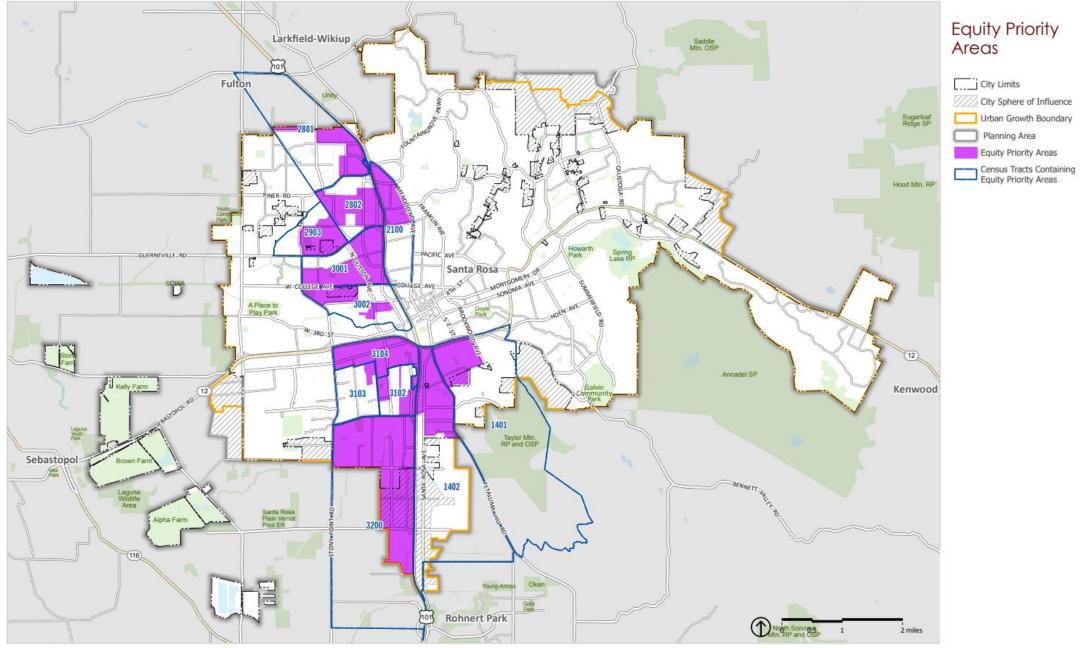
POLICY

A general, overall, and A specific statement that regulates activities in the city, guides direct to achieving over decision-making, and directs implementing action to achieve a Goal. General Plan policies quide City staff, the Planning Commission, City Council, and other City boards' and commissions' decision-making and

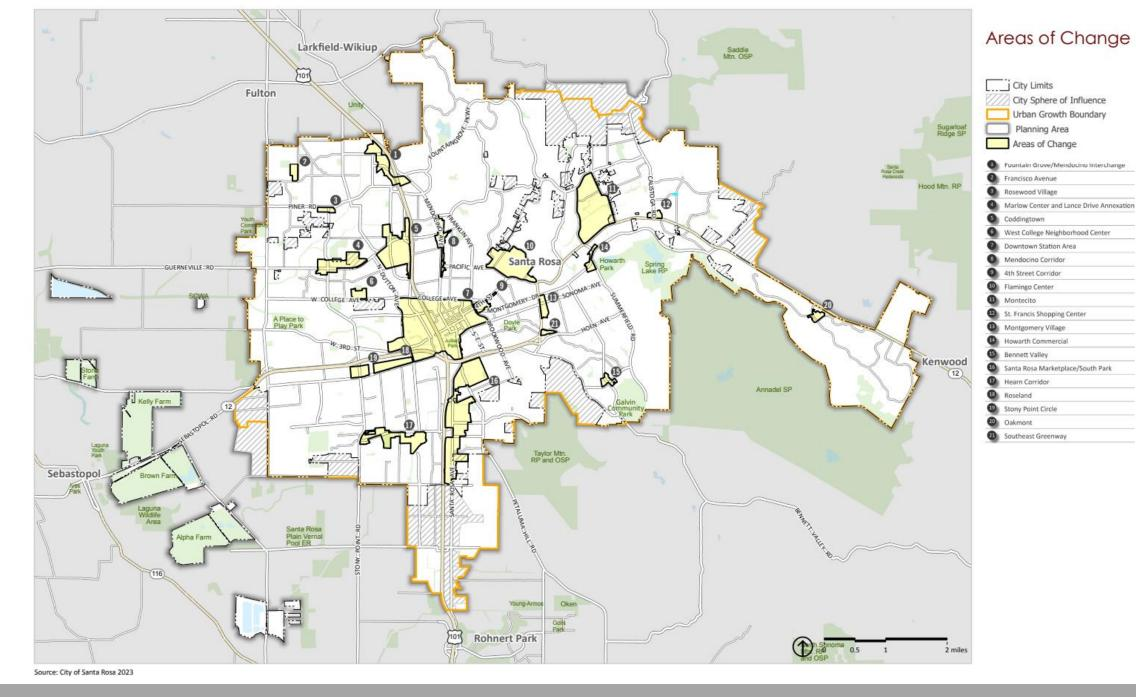
> their review of land development projects.

A measure, procedure, or technique intended to implement one or more policies to help reach a Goal. An action may be ongoing or something that can be completed in a discrete timeframe.

*The City's Housing Element covering the planning period through 2031 was adopted in February 2023. Draft General Plan 2050 does not propose any changes to the Housing Element.



Source: City of Santa Rosa 2023



LAND USE AND **ECONOMIC DEVELOPMENT**



OVERVIEW

How land is used in Santa Rosa can make a big difference in how people feel about and interact in local neighborhoods and in how the local economy operates. General Plan 2050 seeks to reinforce local pride, increase local investment, and bolster the vitality of the city as a whole.

Land Use and Economic Development in the Plan: The Land Use and Economic Development chapter of the General Plan supports thoughtful land use planning and economic development strategies to enhance and build on

neighborhood assets, address current challenges, increase economic and environmental vitality, increase personal opportunity, and improve quality of life for everyone in Santa Rosa.

Land Use Classifications: The citywide land use classifications represent adopted City policy intended to achieve the community's vision. They are meant to be broad enough to give the city flexibility in implementation, and clear enough to provide sufficient direction to carry out the General Plan.

VISUALIZING THE CONCEPT











CHAPTER GOALS

Goal 2-1: Ensure that growth and change serve improve fiscal stability, and enhance quality of

Goal 2-3: Promote livability by creating a

and forces.

NEW IDEAS

- » Require construction measures that make development within 500 ft of Highways 101 and 12 (Action 2-1.3).
- » Support micro-entrepreneurialism, and craft vendors, and community gathering



Jobs-Training Balance Street Dining/ **Retail Activities**

Neighborhood Entrepreneurship

Growth Figure 2-6

General Plan arkfield.W Land Use City Umits City Sphere of Influence Planning Area Land Use Designation Country Residential Very Low Densitiy Resident Low Density/Open Space Low Density Residential Medium Low Density Res Medum Density Residents Medium High Density Res Mobile Homes Retail and Business Services Retail/Medium Res Mixed Usi Office/High Res Mixed Use Office/Med Residential Publinst/Med Residentia Transit Village Mixed Use Transit Village Medium Station Mixed Use Core Mixed Use Neighborhood Mixed Use Maker Mixed Use Business Park Light Industry General Industry Public/Institutiona Parks and Recreati Open Space Agriculture Santa Rosa

CIRCULATION, OPEN SPACE, CONSERVATION, AND GREENHOUSE GAS REDUCTION 3



VISUALIZING THE CONCEPT

OVERVIEW

Responsible management of the built and natural environments now and in the future is essential to ensure the well-being of current and future generations.

Circulation: The General Plan works to further expand the city's transportation options and support the mobility needs of everyone in Santa Rosa, prioritizing modes like transit and bike that minimize greenhouse gas emissions.

Open Space and Conservation: Open space in and around Santa Rosa offers multiple community benefits, including visual enjoyment, watershed protection, recreation use, and hazard risk reduction. General Plan 2050 guides City efforts to conserve (preserve and protect) resources, including the city's open space areas and air quality.

Greenhouse Gas Reduction: This chapter provides goals, policies, and actions to reduce greenhouse gas (GHG) emissions in the transportation and energy sectors, which generate the highest shares of GHG emissions. Additional GHG reducing strategies are present in other chapters of the General Plan where topics such as land use and public services and facilities are addressed. The City's GHG Reduction Strategy, currently under development, will present all City GHG reduction measures in a comprehensive plan.





Connections



Network



Stop Improvements





Conservation

CHAPTER GOALS

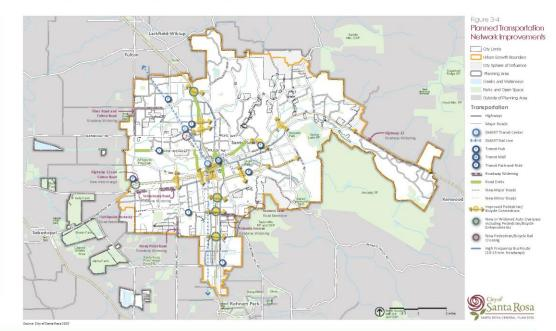
movement of people and goods for all modes of

and public transportation network that reduces dependence on single occupancy vehicles, prioritizing Equity Priority Areas and Areas of

Goal 3-3: Ensure that traffic-related impacts of

NEW IDEAS

- » Prioritize transportation investments that
- » Continue to reduce parking requirements
- » Prohibit new drive-throughs (retail and



4 URBAN DESIGN, HISTORIC PRESERVATION, AND ARTS AND CULTURE



VISUALIZING THE CONCEPT

OVERVIEW

Attractive design of buildings and outdoor spaces, cultural and historic preservation, and art in public spaces support a high quality of life and esteem for Santa Rosa residents and businesses.

Urban Design: The City's urban design standards encourage development to highlight the natural and historical features of established areas, create distinct architectural identities in emerging areas, and protect views of the natural, unbuilt areas surrounding Santa Rosa.

Historic Resources: Santa Rosa's historic resources include sites, structures, districts, and landmarks, marked by a rich architectural heritage, spanning many periods.

Cultural Resources: Native American habitation in the Santa Rosa region began about 7,000 years ago. The city contains almost 200 recorded Native American resources and there is a high potential for finding more Native American sites in Santa Rosa.

Arts: Arts have the power to connect people, promote cultural inclusion and diversity, create civic pride and a sense of community, stimulate the local economy, and inspire the creative spirit.



Native American

Heritage



Preservation





Placemaking

CHAPTER GOALS

Goal 4-1: Preserve and enhance Santa Rosa's community character through attractive urban and environmental design and intentional development.

Goal 4-2: Protect the historic and cultural resources of Santa Rosa and enrich the sense of place and understanding of the city's history and prehistory.

Goal 4-3: Support an empowered, thriving, and inclusive Santa Rosa community connected through the power of art.

NEW IDEAS

The following are some of the new ideas presented in this chapter:

- » Provide planting strips with large canopy trees between the road and sidewalk along commercial streets to support safety and placemaking (Action 4-1.5).
- Remove obstacles for owners of historic properties to support preservation (Action 4-2.11).



SAFETY, CLIMATE RESILIENCE, NOISE, AND PUBLIC SERVICES AND FACILITIES



OVERVIEW

The beautiful environment that attracts people to Santa Rosa also creates potential risks from hazards that can harm people and property and cause economic and social dislocation.

Geologic and Seismicity: The relatively flat valley floor adjacent to highland areas in and around Santa Rosa signifies the presence of active earthquake faults.

Flooding and Dam Failure: Santa Rosa is in the Russian River watershed and has experienced flooding in the past. Rain events can overwhelm local drainages, especially the low-lying areas in the southwest part of the city, where critical sewer treatment facilities are located.

Emergency Preparedness: The City has taken proactive measures to prepare the community for an emergency event and is poised to respond quickly and efficiently in a disaster event.

Public Services and Facilities: The General Plan supports the City's ability to provide superior public services and facilities for the community, including ensuring sufficient water supply, facilitating cooperation with local and regional emergency responders, and expanding efforts to focus policing on community-based solutions.

Climate Resilience: While General Plan 2050 works to reduce GHG emissions and reverse the effects of climate change, effective hazard mitigation must simultaneously support the community's ability to adapt to and recover from changing climate conditions.

Wildland and Urban Fires: Santa Rosa and Sonoma County are prone to wildfire that can be intense and uncontrollable-the area is especially susceptible in the wildland urban interface. The General Plan and other plans and City activities reduce the threat of fires and protect the community.

VISUALIZING THE CONCEPT





Source: FRAP, 2015; Cel065, 2021.





CHAPTER GOALS

Goal 5-2: Effectively manage the potential effects of flooding and dam failure.

NEW IDEAS

- » Create opportunities to proactively relocate
- » Explore options to prohibit increased density



Evacuation Routes

Earthquake Safe Buildings

Figure 5-9 Wildland-Urban Interface Areas

City Limits Urban Growth Boundary City Sphere of Influence Planning Area Creeks and Waterways Parks and Open Space Critical Facilities ---- Transmission Line Electric Power Plants Electric Sub Stations Fire Stations Hospitals Urgent Care Fadlit Libraries Schools Local Law Enforcement Office Dam Location Aimets terface Zones Not a WUE Influence Zone Intermix Zone WUI Zone

Santa Rosa

DRAFT SANTA ROSA GENERAL PLAN 2050

Provide Your Feedback



> YOUR VOICE MATTERS!

The City of Santa Rosa is holding **a series of community discussions** on the draft General Plan 2050 to get feedback on how the city can change, grow, and improve in the years and decades to come. There are several ways you can participate in these discussions and make sure your voice is heard:

OPTION 1: Share Your Comments Today

You can provide your feedback and comments today either by sharing them at any of the open house stations and/or note your ideas on a comment card that you were handed when you entered the meeting.

Make sure you return your Comment Card to a member of the Project Team before you leave for a chance to win a raffle prize!

OPTION 2: Complete the Online Survey

You can also complete the interactive online survey. The survey allows you to view the draft General Plan 2050 Executive Summary, provide feedback on select actions, and provide additional open-ended comments.

Scan the QR code to access the online questionnaire.



HOW WILL COMMUNITY FEEDBACK ON THE DRAFT GENERAL PLAN 2050 BE USED?

This phase will include robust community conversations on the draft General Plan 2050, ultimately leading to City Council and Planning Commission review and adoption of the General Plan in Spring 2024. Community comments and feedback gathered during this phase will help refine the final General Plan document and identify key implementation priorities.







STAY CONNECTED!

Visit the project website for more information on the project and all upcoming events:

www.santarosaforward.com





Let's Begin!

Go to the web link or scan the QR code to the right to open the online survey.

santarosaforward.com/GPSu rvey



NEXT STEPS

Next Steps

- Thank you for your ideas and feedback!
- The Project Team will summarize all community comments and feedback gathered during these discussions. This input will help refine the General Plan.
- Make sure you stay involved in the process! Please visit the project website to follow project updates and learn about upcoming opportunities to get involved. Your ideas, feedback, and perspective is important.

Project Website

Please visit the project website. It contains a wealth of project information, documents, and materials.

www.SantaRosaForward.com

