

Holly Hock Subdivision Tentative Map Time Extension

File Number: EXT23-0001

1650 Meda Avenue

August 24, 2023

Jandon Briscoe, City Planner Trainee Planning and Economic Development



On August 10, 2017, the Planning Commission approved the Holly Hock Tentative Map, which is a 16-lot subdivision located on 2 acres at 1650 Meda Avenue.

Before the Planning Commission

- One-year Time Extension
- Extended expiration from February 8, 2023, to February 8, 2024.

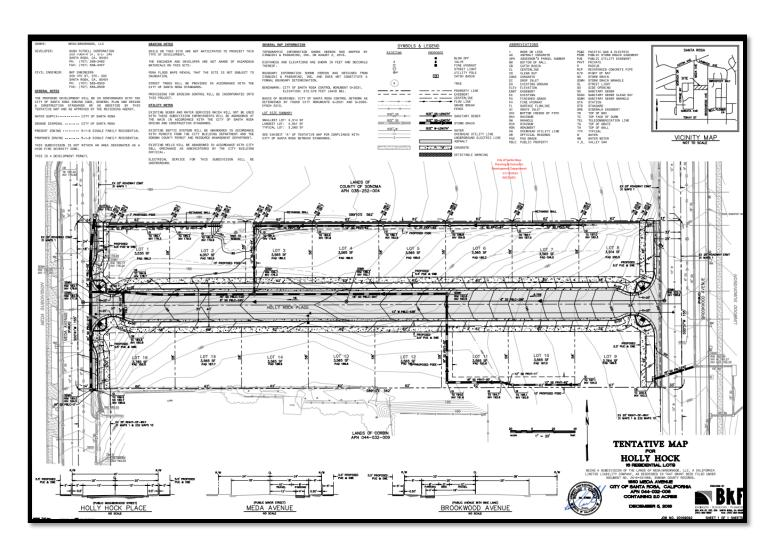




- On August 10, 2017, the Planning Commission, by resolution, approved the Tentative Map and Conditional Use Permit for Holly Hock Subdivision.
- Prior to expiration, the applicant submitted an entitlement on January 18, 2023, to extend the tentative map for one year.

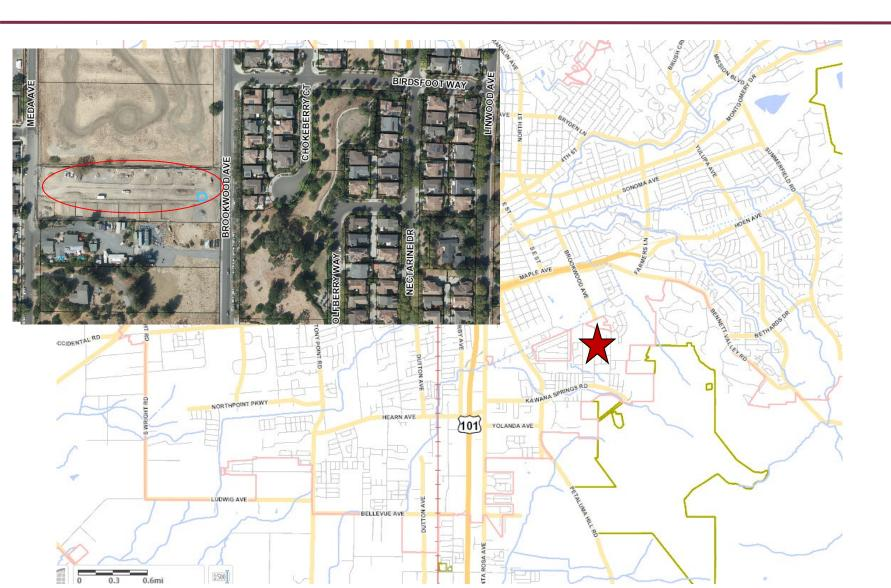


Approved Tentative Map





1650 Meda Avenue – Aerial View

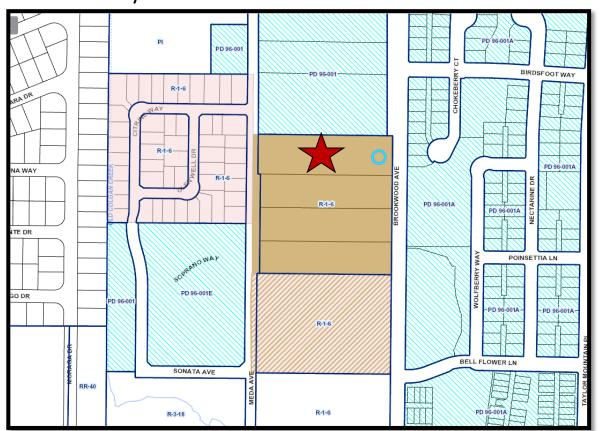




General Plan & Zoning

Zoning: R-1-6

General Plan: Low Density Residential





Environmental Review California Environmental Quality Act (CEQA)

- CEQA Guidelines 15183, for the project is consistent with the General Plan.
- CEQA Guidelines Section 15332 since the project qualifies as in-fill development.





It is recommended by Planning and Economic Development Department that the Planning Commission approve a one-year time extension for the Holly Hock Tentative Map, extending the expiration date to February 8, 2024.





Jandon Briscoe, City Planner Trainee Planning and Economic Development

jbriscoe@srcity.org

(707) 543-3236